Archived: 27 January 2021 17:15:53 From: Sent: Mon, 25 Jan 2021 12:23:22 +0000ARC To: Subject: PLDP Representation | Site ACARD001, Cardrona Sensitivity: Normal Attachments:

CAUTION: External Email

Dear Sir/Madam,

Please find attached, the representation we have prepared relating to our client's land in Cardrona.

The site is referenced in the evidence base supporting the LDP as "ACARD001".

The contents submitted herewith include the Landscape, Visual and Capacity Appraisal and response to the PLDP, both attached.

We would be grateful for confirmation of receipt.

Thank you.

Kind regards,

Ruaraidh

Ruaraidh Thompson Planner



This message may contain confidential information. If you think this message has been addressed to you in error please delete it. You are not entitled to copy or forward it to any third party other than the sender. We would ask any such occurances to be notified to tim@fergusonplanning.co.uk Unless stated nothing in this message shall be taken to be an offer or acceptance of any contract. We are not responsible for any effect that this message or its attachments may have on your IT system. Any views or opinions presented are solely those of the author and do not necessarily represent those of ferguson planning.

Archived: 27 January 2021 17:16:06 From: Sent: Mon, 25 Jan 2021 13:23:18 +0000ARC To: Subject: PLDP Representation | Site ACARD001, Cardrona Sensitivity: Normal Attachments:

CAUTION: External Email

Dear Sir/Madam,

Please find attached, the representation we have prepared relating to our client's land in Cardrona.

The site is referenced in the evidence base supporting the LDP as "ACARD001".

I have included the response submitted to previous consultations with the most recent representation prepared to the PLDP. All attached files form a single representation herewith.

We would be grateful for confirmation of receipt.

Thank you.

Kind regards,

Ruaraidh

Ruaraidh Thompson Planner



This message may contain confidential information. If you think this message has been addressed to you in error please delete it. You are not entitled to copy or forward it to any third party other than the sender. We would ask any such occurances to be notified to tim@fergusonplanning.co.uk Unless stated nothing in this message shall be taken to be an offer or acceptance of any contract. We are not responsible for any effect that this message or its attachments may have on your IT system. Any views or opinions presented are solely those of the author and do not necessarily represent those of ferguson planning.



EXTRACTED FROM

LANDSCAPE + VISUAL IMPACT APPRAISAL LANDSCAPE CAPACITY STUDY

30.01.2019

ILLUSTRATIVE MASTERPLAN

LAND SOUTH OF B7062 , CARDRONA

N.T.S N个 JAN 2019



LANDSCAPE + VISUAL IMPACT APPRAISAL LANDSCAPE CAPACITY STUDY

LAND SOUTH OF B7062, CARDRONA

PREPARED ON BEHALF OF RENWICK COUNTRY PROPERTIES



H E R E + N O W

urban design futures

CONTENTS

Introduction

01 Site context

Site context	5
Planning context	6
Built environment character	7
Built environment assessment	8
Integrated Habitat Networks	9
Landscape Character Assessment	10

02 Landscape analysis

Boundaries, trees + woodland	13
Landform & drainage	14
Built context	15
Landscape appraisal	16

03 Landscape and visual analysis

Viewpoint / receptor analysis	18
Viewpoint photography: site	19
Viewpoint photography: landscape context	21
Visual appraisal and analysis: summary	22

04 Landscape capacity

Landscape capacity	24
Landscape recommendations	25
Urban design options	26
Urban design - notional housing layout	27
Indicative sections	28
Indicative masterplan - illustrative	29



INTRODUCTION + METHODOLOGY

This report provides an analysis and appraisal of the landscape character and capacity for development of the land to the south of the B7062 where it forms the existing southern extents of the settlement of Cardrona. Land within this study area is being proposed for potential housing development by Renwick Country Properties. This report describes the landscape qualities and its capacity for housing development.

The study provides a landscape and visual capacity appraisal for a new housing development and includes an analysis of the impact of potential housing development on the landscape character and townscape context. It includes recommendations and mitigation measures which would positively enhance the site's landscape character and value, and help to manage the impact of housing on the visual amenity of this site.

This report is prepared by HERE+NOW with urban design expertise input from consultants at Urban Design Futures. Landscape analysis informed an early urban design layout response which provided extents and locations of development envelopes which form the basis for the assessment work.

For the purposes of landscape analysis, visual impact appraisal and landscape recommendations, it should be noted that development is only being considered in the lower part of the overall study area. Control of the overall area in ownership is retained which enables a comprehensive approach to be taken. As such, diagrams and landscape analysis / recommendations make specific reference to the stretch of land fronting the B7062 between the existing semi-detached building in the north west corner and the field boundary diagonally opposite the junction of B7062 with Cardrona Way.

The analysis and appraisal exercise was carried out by desk and field survey, with photography taken using a AF-S NIKKOR 18-70mm lens set to 50mm. Individual photos were stitched using Adobe Photoshop 'automate photomerge'. Photographs were taken on publicly accessible land from a height of 1.65m using a Nikon D80 505Si SLR.

A range of viewpoints were visited in order to appraise visual impact, the local site impact, and potential changes to landscape character arising from the proposed development. The report identifies any significant direct or indirect impacts on the character of the landscape and the visual impact from these viewpoints.



Land ownership indicated over Google Earth aerial imagery.

A zone suitable for potential housing development is indicated as a finding in this report; landscape analysis diagrams use the ownership boundary for the purposes of locating information and for ease of cross referencing.

01 SITE CONTEXT

SITE CONTEXT

THE SITE LOCATION

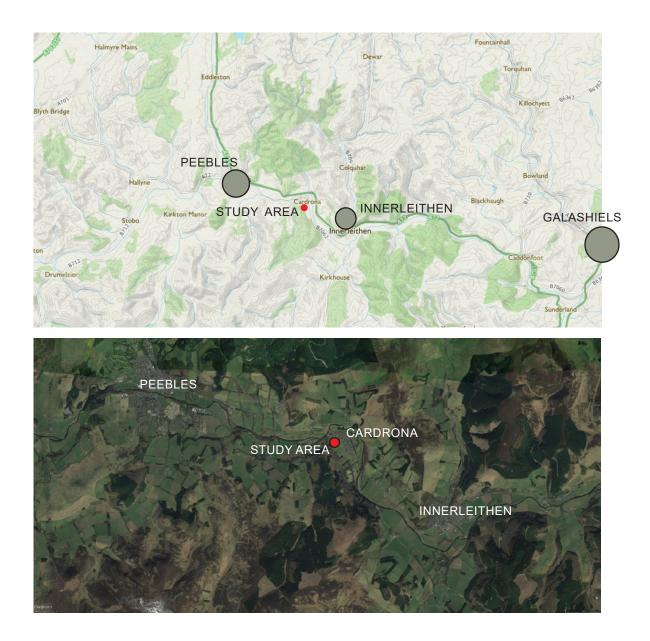
The sudy area is located on the southern fringes of the existing settlement of Cardrona, a village which is approximately 3 miles east of Peebles and 3 miles west of Innerleithen, two key settlements in the Scottish Borders.

Cardrona is accessed via the A72 to the north, or the B7062 to the south, both routes offering good transport connections. 15 miles east is Galashiels, which benefits from the Galashiels Rail/Bus Interchange. Cardrona is approximately an hour's drive from the centre of Edinburgh, and the cluster of Tweed Valley settlements (Peebles, Cardrona, Innerleithen) have very much formed their own economy and offer based around outdoor pursuits and the leisure industry.

The Cardrona MacDonald Hotel is an important local employer, and the golf course a key feature of this leisure landscape. In addition, visitors come from much further afield to enjoy the excellent biking infrastructure - routes, trails and cafes set within the rural Borders landscape setting.

The study area is within an agricultural area of coarse grassland currently used for sheep grazing. The southern extents give way to the summit of Cardrona Hill, and the north edge of the site is fronted onto by the residential properties which back onto the B7062. There is evidence of informal use of the fields for dog walking, linking into the wider footpath network.

The only existing building within the study area is a sub-station, in the north west corner; there is an underground gas (ethylene) pipeline within the area to the south, route indicatively shown on the landscape analysis diagrams on p15.



PLANNING CONTEXT

The site is an area of open agricultural fields designated within the Tweed Valley Special Landscape Area (SLA2). This designation is described in fuller detail on p9, where the landscape character is appraised.

Immediately to the north of the proposed development site is a site identified for mixed use development - MCARD007, South of Horsbrugh Bridge (1.95ha.) This site has been allocated with a housing capacity of 5 units.

Further north, at the main approach to Cardrona from the A72 another housing site is identified - MCARD006, North of Horsbrugh Bridge (1.59 ha.), with an indicative housing capacity of 25 units. This housing designation is supported by landscape and open space policies -LCARD001- open space and LCARD002 - woodland.

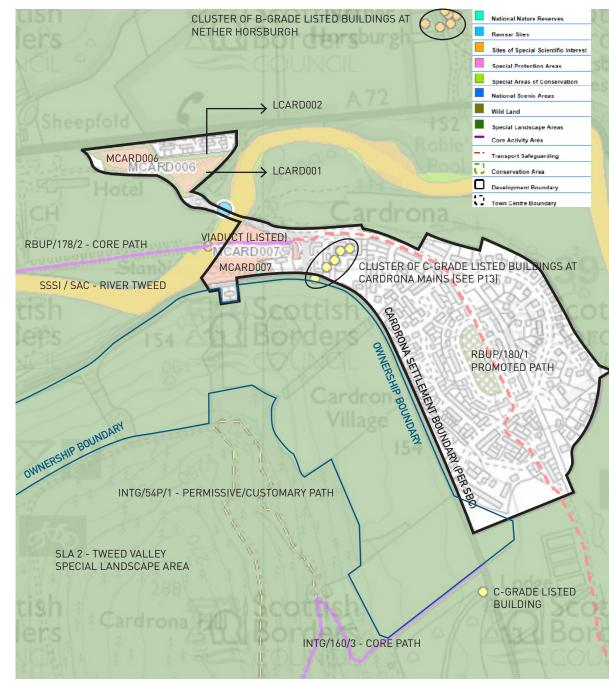
The historic settlement at Cardrona, Cardrona Mains, is formed of a group of C listed buildings, which are situated immediately to the north of the proposed site boundary.

There are core paths in the area, which are noted to be very well used, however they do not bound or cross the proposed site.

ENVIRONMENTAL DESIGNATIONS

There are a number of environmental designations within the landscape context of Cardrona, specifically the River Tweed is both identified as a Site of Special Scientific Interest (SSSI) and a Special Area of Conservation (SAC).

The wider landscape context comprising the Tweed Valley and associated open countryside is a Special Landscape Area (SLA).



Extract from Scottish Borders Local Plan (2016), with ownership boundary overlaid

BUILT ENVIRONMENT CHARACTER

The majority of settlements in this part of the Scottish Borders including Peebles, Innerleithen and Walkerburn, which are all in relatively close proximity to the site, began as ribbon developments located on the main roads that ran through the valley floors before gradually expanding outwards to take the forms that they have today. The original buildings are characterised by predominately stone walls with a natural or harled finish, steeply pitched slate roofs and narrow sash and casement windows and dormer windows in the roof space.

The modern village of Cardrona takes many of its cues from these traditional building forms. The layout comprises relatively compact terraced houses grouped in mews courtyards around the original C listed Cardrona Mains together with a larger and looser arrangement of terraced and semi detatched houses to the south grouped around a large village green. The mews houses are predominately 1.5 - 2 storey and generally finished with a white render although they also contain some small elements of natural stone and timber. Roofs are steeply pitched with a grey slate finish throughout and incorporating dormer windows projecting above the eaves as a repeating feature. The houses grouped around the village green are more stylistically varied incorporating a mixture of natural stone, brick and render but again characterised by steeply pitched roofs and dormer windows.

There is a short terrace of original 1.5 storey stone cottages immediately to the north of the site (photo 1) and a semi-detatched pair of original 1.5 storey stone cottages immediately to the west (photo 2).

The B7062 which runs along the eastern and northern boundaries of the site currently forms a boundary edge to Cardrona with the majority of development turning its back onto the road.







Innerleithen Main Street and traditional building forms stone walls, steep slate roofs, sash and casement windows



Mews terraced housing around Cordrona Mains + adjacent traditional stone cottages



Photo 1



Photo 2

BUILT ENVIRONMENT ASSESSMENT

Drawing from good examples of housing in Borders settlements, and having reviewed the Scottish Borders Council's SPG 'New Housing in the Borders Landscape', the following principles are noted which could be taken forward as design recommendations to guide siting of housing in this landscape context:

- The site is visually sheltered due to the associated topography which allows housing to front onto an existing infrastructure corridor thus completing the village fringe of Cardrona;
- Housing will be integrated with the surrounding landscape using planting to create a strong boundary, as woodland backdrops are typical in the Tweed Valley region;
- Housing design should take cognisance of SPG advice especially in relation to roof pitch (the majority of roofs on older houses in the Borders are pitched at between 40-45 degrees), eaves design and window proportion (windows in Borders architecture are traditionally designed with a strong vertical emphasis);
- Layout design should avoid the use of excessive under-building, and instead should aim to orient buildings parallel with the contours, older houses tend to have a relatively narrow plan depth and short frontage. House plan design should be considered to limit landform manipulation and shallow roof profiles;
- Well designed and carefully sited houses will look more pleasing and provide shelter from prevailing winds and rain;
- Building material should relate to adjacent housing / vernacular - which is observed to be principally natural stone and wet dash render with slate roofs.



New housing in Cardrona village - one and a half storey with steep roof pitches and consistent materials palette



B-grade listed building at Nether Horsburgh buildings set against a woodland backdrop



Integrating historic buildings - Cardrona Mains, on opposite side of the B7062

INTEGRATED HABITAT NETWORKS

A number of notable areas of habitat value are recorded on the Habitat Map of Scotland (HabMoS) as prepared and made available by Scottish Natural Heritage. An extract is referenced opposite, annotated with the habitats identified in this survey.

- Woodland block within fields broadleaved deciduous plantations
- Field boundary / wind breaks 'highly artificial coniferous plantations'
- Cardrona Hill highly artificial coniferous plantation, with pockets of [Betula] woodland not on marshy terrain.

From these habitat areas, best practice would encourage buffers to be extended which represent areas of potential enhancement and dispersal areas for the mapped habitats. There is potential to improve the network of woodland blocks and field boundaries by planting further areas to connect stand-alone woodland areas.

In terms of sensitively siting housing in the countryside, or fringes of an existing settlement, the woodland offers a well established and visually dominant back drop.

The area of arable land which constitutes the majority of the potential development site could be brought into active management for local biodiversity, with grazing reduced to encourage flora found in the acid alpine, subalpine and extensive grassland habitat area identified to the west where grazing is less intensive.

Neutral grassland on the settlement fringe could offer connective habitat mosaic to strengthen and augment the more valuable habitat typologies.



Extracted from the HabMoS Web Map Viewer (SNH, Dec. 2018)

A Landscape Character Assessment (LCA) was completed for The Borders as part of the Scottish Natural Heritage (SNH) national programme of landscape character mapping. The landscape is comprehensively described in report No. 112, published 1998, using a range of distinct Landscape Character Types. These reflect site-specific qualities and characteristics including human influences and natural processes which shape the land.

The Landscape Character Assessment was referred to in the process of desktop survey for assessing the land to the south of Cardrona, and forms a valuable resource in assessing the potential development site. It provides a valuable baseline to appraise the landscape setting as typical or otherwise of the specific landscape character of the Tweed Valley setting. The reporting offers a source of information for managing change within the landscape, and the recommendations within this report are also referenced.

LANDSCAPE TYPE

The study area is located within the <u>Upland Valley with</u> <u>Woodland</u> landscape type, an enclosed valley landscape with significant woodland cover. The key qualities of this landscape type are:

- Meandering river valley, strongly enclosed by uplands;
- Flat valley floor; prominent terraces;
- Strong influence of woodland, with extensive coniferous forest plantations prominent on valley sides, and mature hedgerow tree lines, broadleaf, and mixed policy woodlands on valley floor;
- Traditional dwellings, farmsteads and hamlets clustered at the foot of valley side slopes;
- Mill towns prominent on valley floor and sides.

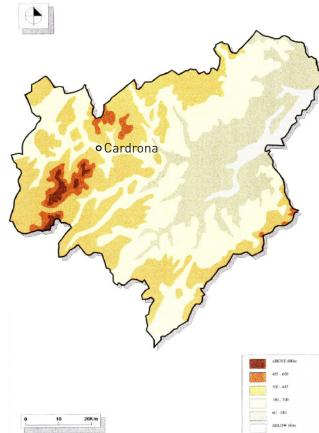


Figure 4 from the SNH review 112 - The Borders Simplified topography map

FEATURES OF THE LANDSCAPE - TOPOGRAPHY

Cardrona is situated deep within the incised valley of the River Tweed, between the Moorfoot and Lammermuir plateaus. Where the existing settlement is sited on an alluvial terrace, the proposed development site rises up a till terrace; these foot slopes are distinctive in the area and often form a backdrop to existing settlement extents.

LANDSCAPE DESCRIPTIONS

Regional Landscape Area: Central Southern Uplands

Landscape Type: (25) Upland Valley with Woodland

Landscape Character area: Upper Tweed landscape character area

LANDSCAPE CHARACTER AREA

Views are generally enclosed by interlocking spurs of the valley sides, and the smooth undulating profile of the surrounding uplands. Intermediate visual horizons area formed by hedgerow trees and woodlands. There is a rich diversity of textures and colours arising from the pattern of pastoral land use and the strong woodland structure, which is intermixed with modern settlement and industrial heritage features and structures. Overall, this landscape structure gives a pleasing sense of shelter and allows features and buildings to sit comfortably in the landscape.

The SNH review (1998) assesses this landscape character area to have a low to intermediate internal intervisibility, and a low external intervisibility. This is due to the limited capacity for views in or out, with views being confined to the immediately adjoining upland areas.

The area is however assessed to have high visual sensitivity, as it is frequently viewed by local, regional and tourist traffic. This is offset by the enclosed / intimate scale of the landscape, where views are glimpsed or are restricted due to the high diversity of landscape scale and features. The report summarises the positive attributes of this landscape area as follows:

- strong topographic definition;
- strong visual enclosure;
- relatively high percentage of woodland and forest cover;
- diversity of large and small scale features giving high visual interest and appeal;
- designed policies and parklands make significant contribution to woodland cover and character;
- landscape and environmental sensitivity recognised by multiple existing designations.



View towards the proposed development site, over the River Tweed, footbridge, and towards housing typical of the Borders vernacular architecture



View along the B7062, with shelter belts and stone dykes, typical of the Upper Tweed landscape character area

FEATURES OF THE LANDSCAPE - MIDDLE TWEED

LAND USE: TREES + WOODLAND

Small woodlands and shelterbelts are a particularly important element in many Borders landscapes and it will be important to continue to encourage sustainable management of existing examples. Field boundaries in the valley floor are predominantly formed by hedgerows with frequent mature tree lines and deciduous or coniferous shelterbelts. Woodland is an important element of this landscape type. Many of these include a variety of species and are well integrated into the landform.

Landowners are encouraged to establish new woodlands which enhance the character and appearance of landscape, encouraged to plant hedgerow trees, small groups of amenity trees and shelterbelts where appropriate. Although hedgerow loss now appears to be stabilised, much still requires to be done to promote restoration and replacement of the existing resource. Similarly, continued and widespread support is required for the restoration of dykes and other traditional stone structures.

SETTLEMENTS

The main settlements of Peebles, Innerleithen and Walkerburn are mainly built of grey whinstone; the light coloured buildings of later development are conspicuous against the darker fields and trees.

TOPOGRAPHY

The Upland Valley with Woodland landscape type is characterised by the strong relief of the enclosing uplands. The valley sides are generally smooth and moderately to steeply sloping.

BOUNDARIES

The extents of the study area follow existing field boundaries of agricultural land to the south of Cardrona. The northern boundary follows the B7062 roadside verge and fenceline, and is defined by a drystone wall which is retaining in sections. This drystone dyke is in good condition and is a key landscape feature along this route.

The B7062 is a locally well used route linking between settlements, and is also used by local walkers and cyclists accessing wider distance active travel networks.

The north west corner is adjacent to a semi-detatched residential building which fronts onto the B7062, with gardens extending some 20m up the slope to the south. Extending from this building to the south is a field edge defined by a mature coniferous shelterbelt plantation, which is enclosed with a post-and-wire fence.

To the south the ownership boundary is defined by mature mixed woodland which covers the majority of the flanks and summit of Cardrona Hill.

TREES + WOODLAND

There are sub-boundaries within the site, defined by blocks of woodland and shelterbelt field boundary plantations, which offer the division of landscape into compartments with a north east aspect. Setting housing development against a background of trees is one of the most successful means by which new development can be absorbed into the landscape. The existing woodland block and the field boundary trees offer a framework structure which could be expanded and enhanced to reduce the visual impact of the new development.

Tree and hedgerow planting can be invaluable to visually integrate development with the landscape, and the existing windbreak tree plantations offer a basis for further planting proposals.



LANDFORM + DRAINAGE

The study area is located on the lower extents of a till terrace, where the topography rises from the alluvial terrace where the existing settlement of Cardrona is sited.

These foot slopes are locally distinctive, and many Borders villages and hamlets nestle tight into their lower slopes, visually back-clothed by the landform and often associated with forestry or woodland cover.

As such, the proposed development site is sloping, from south to north into the valley of the River Tweed. Any resultant distortion of the landform to create a building platform could be visually disruptive; especially if retaining walls are required on the downhill side of the excavations where the existing stone dyke already forms a retaining wall.

Housing at the existing extents of the settlement to the south runs parallel with the contours, with the B7062 also largely taking this line.

Due to the steep gradient of the slope there is no standing water, however it is noted that where the ground has become compacted the ground can be boggy underfoot. Planting on the uphill side may help to stabilise the ground and reduce run-off into the roadside area or the potential developable area.



BUILT CONTEXT + INFRASTRUCTURE

The study area runs parallel with the B7062, an existing infrastructure route which forms the current extents of the settlement at Cardrona. The locations of signage announcing the extents of Cardrona is indicated on the diagram opposite: notably the south eastern sign is un-associated with any evident built environment feature.

At the historic settlement of Cardrona Mains, there is a cluster of C-listed buildings, which are now fully integrated within the sub-urban expansion forming Cardrona village. It would be important that new buildings do not detract from the setting, aspect or privacy of existing buildings, in particular the character and distinctive style of the buildings associated with the Cardrona Mains listed building cluster.

Existing housing is currently set back from the B7062, with back gardens extending towards the road separated in the southern half by a narrow buffer of new woodland planting.

There is a gas pipeline located in the southern portion of the study area – the position indicated is extracted from hard-copy records, and is indicative only. An overhead electricity pylon passes through the site.

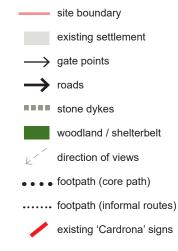


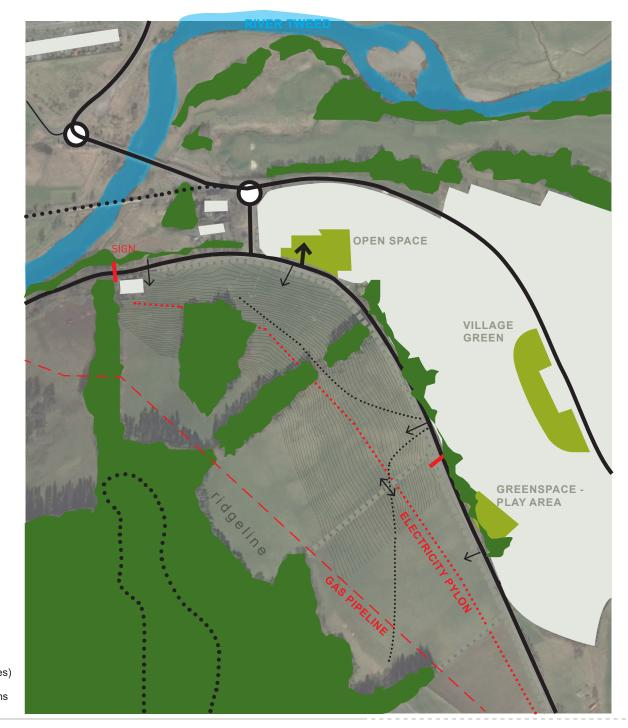
LANDSCAPE APPRAISAL

The landscape setting to the south of the village of Cardrona is characterised by its sloping ground of complex topographic form and of small scale landscape compartments defined by plantation and shelterbelts. It is strongly back-clothed by the mature mixed woodland on the summit of Cardrona Hill. The lower reaches are bounded by a drystone dyke in good condition, and field boundaries are defined by a combination of drystone dykes, shelterbelt plantation and post-and-wire fencing.

In the wider landscape context, the study area occupies a low lying till terrace, nestled tight to the edge of an alluvial terrace. It is visually contained by the interlocking hillside spurs of the wider landform, and views to and of the site are fragmented by tracts and blocks of mature coniferous and mixed deciduous woodland planting.

If new housing is to be absorbed successfully into this landscape setting it is important that this strong landform, the field patterns and the tree and hedgerow cover are integrated and respected. The localised retaining edge to the B7062 will need careful treatment, so that housing doesn't appear elevated in relation to the existing settlement, and the extents of housing development need to make distinctive approach / gateway definition as perceived from this route.



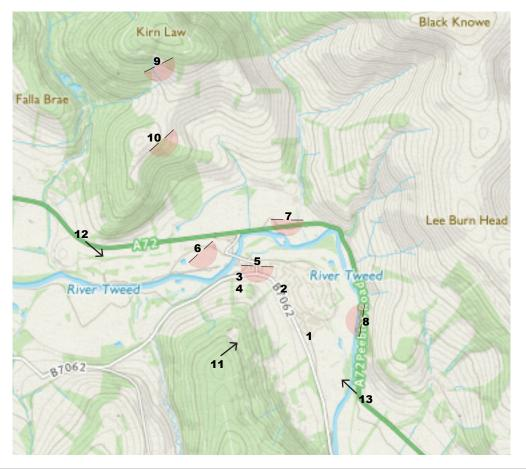


03 LANDSCAPE + VISUAL ANALYSIS

VIEWPOINT / RECEPTOR ANALYSIS

In order to assess the study area's capacity for housing development in terms of potential visual impact, development is only being considered in the lower part of the site.

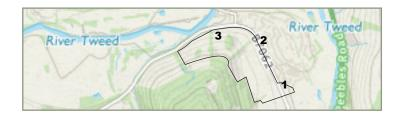
The full study area is photographed, and control of the overall area is retained which enables a comprehensive approach to be taken, however a working approach of considering an envelope of potential development one unit deep along the route of the B7062 was adopted. The study area and a number of visual receptor locations in the landscape context, such as high points and roadside views were visited. These are summarised below.



ID	Descriptive name	site visible	Notes
Stud	y area viewpoints		
1	View into site from junction of B7062 with Cardrona Way	Yes	
2	View across site from B7062	Yes	
3	View across site from existing houses on south side of B7062	Yes	
4	High point at south west corner of site	Yes	
Land	lscape viewpoints		
5	Roundabout at approach to Card- rona from the west	Yes	
6	View back along access road to MacDonald Hotel towards site	Yes	Shoulder of hillside obscures eastern half of proposed area for development.
7	View across River Tweed towards site from access to Nether Hors- burgh	No	View of elevated areas of fields in study area, but not of proposed area for housing.
8	View from A72 roadside layby	No	Screened view of elevated areas of agricultural fields in study area, but not of proposed area for housing.
9	View from Kirn Hill	Yes	Western side of proposed housing area visible.
10	View from Castle Hill	Yes	Western side of proposed housing area visible.
11	View from Cardrona Hill	No	Woodland cover.
12	View from A72 Eastbound	No	Ownership area visible, but not site for proposed housing.
13	View from A72 Westbound	No	Screened view of elevated areas in study area, but not of proposed area for housing.

VIEWPOINT PHOTOGRAPHY : STUDY AREA

Local views of the study area are principally perceived from the B7062 local transport route, which is used by car drivers for local access, cyclists linking into wider active travel routes, and walkers. There is some use of the fields for dog walking, with desire lines noted in gaps in the shelterbelt and at gates between fields. Views are up the hillside towards the tree topped Cardrona Hill, and along the road corridor as framed by the drystone dyke and woodland roadside planting.





VP1 - View into study area from junction of B7062 with Cardrona Way



VP2 - View across study area from B7062



VP3 - View across study area from existing houses on south side of B7062

VIEWPOINT PHOTOGRAPHY : LANDSCAPE CONTEXT

There is no complete view of the study area, and like the settlement of Cardrona itself near views of the built environment are fragmented by mature tree planting and the complex topography of terraced landform, interlocking hillside spurs, and undulation along the roads. A direct view of a small part of the site is presented at the roundabout which marks the north west gateway into Cardrona village. Views from receptors further afield at the MacDonald House Hotel & Resort, and from the A72 are highly fragmented by existing housing development and substantial woodland blocks and shelterbelts associated with Cardrona golf course.





VP5 - Roundabout at approach to Cardrona from the west



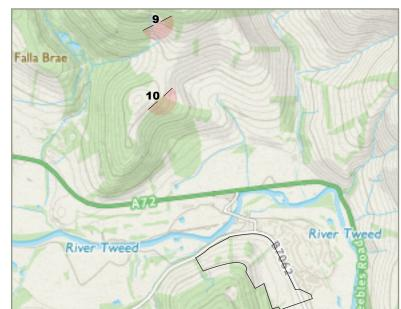
VP6 - View back along access road to MacDonald Hotel towards site

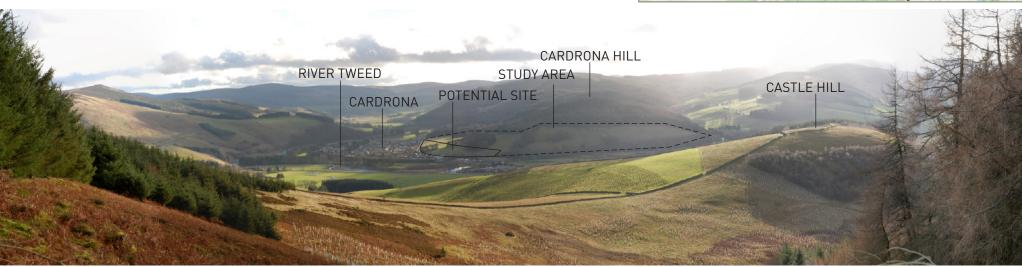


VP8 - View from A72 roadside layby

VIEWPOINT PHOTOGRAPHY : LANDSCAPE CONTEXT

The study area is visible from the elevated viewpoints of Kirn Hill and Castle Hill, to the north of Cardrona on the opposite valley side of the Tweed Valley. Cardrona itself is well sited in the typical Borders landform, located on the alluvial terrace of the south bank of the River Tweed, and visually enclosed by the steeply rising landform to either side of the valley.





VP9 - View from Kirn Hill



VP10 - View from Castle Hill

VISUAL APPRAISAL: SUMMARY DIAGRAM

This diagram summarises some of the key findings from the visual appraisal and analysis at key receptor sites and locations.

In relation to the study area, particular consideration should be taken concernina:

- There are uninterrupted views of the North-Western side of the • study site from elevated view points at Kirn Hill and Castle Hill in the well used recreational area of Glentress Forest, however these particular elevated locations are not on main access tracks / recreational routes:
- The experience of the B7062 where the land is elevated by . approximately 1m should be carefully planned, where the existing drystone dyke forms a retaining wall and the land within the study area is elevated above the horizontal alignment of the road corridor;
- More localised receptors including the existing housing at • Cardrona, in particular at Cardrona Mains where the historic farm buildings are integrated into the urban fabric and form a well articulated building layout. Housing development should take cognisance of the visual complexity arising from the combination of landform, planting, and built environment layout and massing;
- There are open views of the elevated parts of the fields from • receptor locations in the north and east, and therefore these elevated reaches are not considered appropriate for housing development.

Black Knowe Kirn Law **Distant** partial view of site from elevated viewpoints in the North No view from A72 approach eastbound: interlocking hillside Within valley (A72 Head receptor) views of Partial views from MacDonald House site entirely screened Hotel & Resort by housing and mature woodland / River shelterbelts River Tweed Views of elevated parts of fields from A72, but not proposed area for housing development Views to site from South obscured by woodlands No view from A72 approach westbound: interlocking hillside spurs

spurs

04 LANDSCAPE CAPACITY

LANDSCAPE CAPACITY

Landscape capacity is the measure of the degree of acceptable modification that the landscape can absorb (PAN 44). This study appraises and reports on the proposed development site's sensitivity and the potential of new elements to strengthen its positive features, which can ameliorate the impact of elements which might otherwise detract from the overall integrity of the landscape.

The landscape appraisal (p16) summarises the existing natural features, describes the site's edges, landform and groundcover vegetation; together these landscape components create a landscape of medium capacity - i.e. it is a site which is undulating, creating a strong backdrop, and which benefits from tree cover and field boundary planting to create a medium scale landscape of distinctive compartmentalisation.

The lower portion of the study area as enclosed by the structural planting associated with the field boundary shelterbelt plantations has capacity for built development, largely due to the complex topography which offers strong back-clothing, and the shelterbelt and forestry plantation associated with the site and within the landscape context which forms landscape compartments in this undulating landscape.

While housing development is often considered to have a negative impact on the visual amenity of a landscape, there is also potential for the integration of new positive elements, for the healing of unresolved boundaries and landscape edges, and for the mitigation of negative structures or elements in an existing landscape. These actions may increase the existing landscape's capacity for development, or may enhance an existing environment for both the settlement and its context. The notes opposite establish a landscape led approach based on a set of design considerations which would result in appropriate and sensitive development:

OPPORTUNITIES

- 1. The landform defines this site and is typical of Borders settlements nestling tight into foothill terraces: there is an opportunity to reference vernacular Borders architecture in creating a stronger settlement edge to the south of Cardrona.
- 2. The lower reaches of the fields have a medium visibility from limited elevated viewpoints (i.e. those in the north only), and these fields are not visible in far distance views from the main receptor of the A72 road corridor.
- 3. Local views from the existing housing and B7062 corridor are generally screened by woodland planting, and the significant majority of these existing houses face away from the site i.e. back gardens extend to the south.
- 4. The woodland block and the tree topped summit of Cardrona Hill offers an excellent degree of visual back clothing and ensures there is no view where new housing development would punctuate the skyline.
- 5. The shelterbelts associated with the existing field boundaries offers a good degree of visual complexity, reducing the overall effect of housing in the proposed site.
- 6. The area is well used by walkers and cyclists, and there is an opportunity to improve the safety and resource of active travel routes where the B7062 enters the southern edge of Cardrona to create better and more user-friendly links with other core paths.
- 7. Housing on the other side of the B7062 would take advantage of existing infrastructure, and would help to strengthen the gateway into Cardrona when approaching on this route.

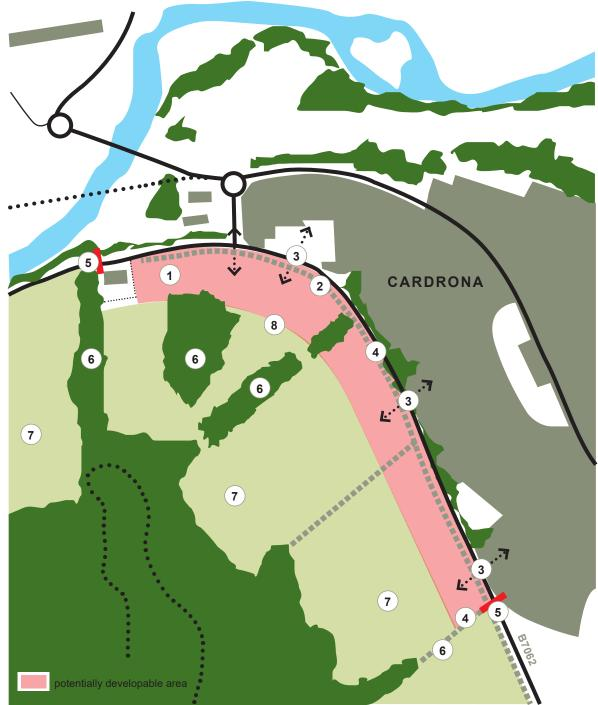
CONSTRAINTS

- 8. The land in this study area is identified as a Special Landscape Area. It would be essential that any development is sensitive to the features and built environment character associated with this designation.
- 9. The land is steeply sloping from the B7062 roadside, and development will need to be carefully designed to respect this topography without resulting in extensive under-building or heavily engineered landform manipulation.
- 10. Vehicular access off the B7062 will need to establish sight line implications on the bend in the road, and shouldn't detract from the route's 'country lane' character which is enjoyed by a range of active travel users. The masterplan must carefully consider the integration of all modes of transport wherever possible.
- 11. The southern boundary of the proposed development area will be visually elevated, and the landscape treatment of this boundary should carefully integrate with the features, typologies and scale of this landscape character area.

LANDSCAPE RECOMMENDATIONS

The character of the landscape within the envelope defined in this diagram - due to its undulating landform and associated tree belts / pockets - can absorb sensitively designed housing development. The following recommendations are put forward for consideration at an early stage in the development of the housing layout plan:

- 1. Buildings should be arranged parallel to the contours to complement the topography. A single line of houses fronting the B7062 is likely to be well integrated, as no buildings will be seen against the sky rather they would be seen against a solid backdrop of fields and woodland.
- 2. The existing drystone dyke should be retained. Design should reference the existing semi-detached houses to the north west of the potential development area, for cues to edge treatment and frontage to the road.
- 3. Footpath and visual connections should 'knit' new housing development with the existing settlement fabric and road and pedestrian infrastructure should be fully integrated.
- 4. Footpath improvements could be integrated as part of the design of the driveways / frontages, improving the use of the B7062 as part of a village circular (it is currently used informally in this manner, however safety and the experience of this route could be enhanced). Consider appropriate wayfinding signage promoting linkage to the Core Paths, e.g. the INTG/160/3 - core path at the south east boundary of the study area.
- 5. New gateways into Cardrona should be defined by positioning appropriate signage, introducing sensitive street lighting design, and moving the point of speed limit change.
- 6. Shelterbelt woodlands should be brought into positive management and enhanced, and extended / newly planted through supplementary broadleaf tree planting along field margins of retained agricultural land.
- 7. Land which is not suitable for housing development should be actively retained as agricultural land, and the landowner could explore opportunities for enhancing habitat value in line with the findings of the Habitat Map of Scotland (p9), i.e. managed for Acid Alpine, Subalpine and Extensive Grassland.
- 8. The garden boundaries of proposed new housing should adopt a landscape treatment typical of the Borders countryside e.g. taking on the field boundary character and made defensible using low hedgerows or a drystone dyke, with hedgerow trees.



URBAN DESIGN, MASSING AND NOTIONAL LAYOUT - OPTIONS EXPLORATION

Led by the landscape findings of the analysis, visual impact appraisal, and research into vernacular / contextual development precedent in the Scottish Borders, a series of notiotial housing layouts were explored. These are included here to demonstrate the potential capacity of the land area identified as suitable for housing development. Housing is limited to the lower extents of the ownership area, as land further south is not assessed to be suitable for housing development.

These are notional and for indicative purposes only; more detailed design should be undertaken to determine the unit numbers, and should be guided by landscape considerations, available infrastructure capacity, and Scottish Borders Council SPG policies.



OPTION 1

Nodal density at the two gateway locations defining the settlement of Cardrona. Inspiration drawn from the mews / courtyard development typologies found within Cardrona village. Cross sectional studies discourage this option due to extents and visual invasion of landform manipulation required to the south.

OPTION 2

Nodal density at the two gateway locations defining the settlement of Cardrona. Articulation of frontage by introducing second mews / courtyard on bend in B7062. Not practicable due to topographic constraints.

OPTION 3

Development fronts entirely onto B7062 in a single unit depth layout. Brings the existing semi-detached housing to the north west into context. Layout aims to create variety along the sequential experience of the B7062 by setting houses back from existing drystone dyke in the retaining portion, and introducing a secondary route which could be used by pedestrians as part of a village circular.

NOTIONAL HOUSING LAYOUT



- 4 bed detatched 1.5 storey, possible split level, double garage + 2 pp
- 3/4 bed terraced houses 1.5 storey, possible split level, integral garage + 2 pp

All houses to be in modern vernacular style to complement that of Cardrona

existing dry stone retaining wall retained. New informal admixture access road to accommodate level difference + enable safe curtilage access. Landscaped open space edge to incorporate possible swales + 20% visitor parking

Village entrance/ 30mph speed limit extended to Cardrona Way junction. B7062 incorporated within village envelope.

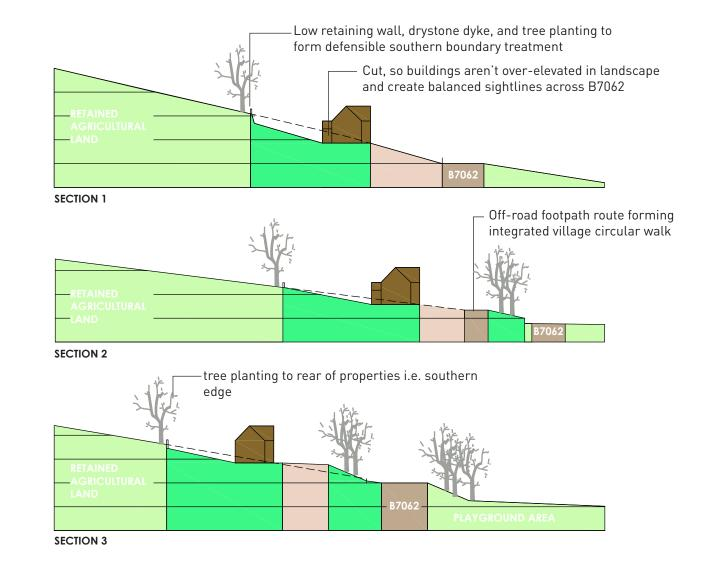
Safe pedestrian crossing point link to connect with existing play area + The

INDICATIVE SECTIONS



View from B7062 looking westbound, over north west corner of study area.

These sections are based on the building proportions and height of the existing residential property located at the north west corner of the proposed site for housing development.



INDICATIVE MASTERPLAN - ILLUSTRATIVE



The findings of this report confirm that the study area is located in a sensitive landscape location, which is distinctive and typical of its landscape character and context. With sensitive integration relating to the existing built context of the village of Cardrona, the lower reaches of the site can accommodate well considered housing development.

Well designed housing development could achieve more positive gateways into Cardrona on the B7062, enhance its relationship with the adjacent countryside setting by creating a more locally distinctive edge of built environment form, and reference vernacular Borders settlement pattern which includes nestling villages tight to the lower reaches of foothill terraces.

As such, housing development, from a landscape and visual viewpoint, could be successfully accommodated within this lower reach, a defensible edge defined by landform (retaining drystone dyke) and tree planting formed, resulting in the enhancement of the southern edge of the settlement. Land South of the B7062, Cardrona

Representation to the Scottish Borders Local Development Plan 2 Main Issues Report

RONA

Renwick Country Properties

January 2019







Contents

- 1. Introduction
- 2. Cardrona Context
- 3. Housing Opportunity
- 4. Effective Land Supply Criteria
- 5. Conceptual Masterplan
- 6. Summary and Conclusions

Author:	Checked By:	Date:
		30/1/19



Introduction

Overview

- 1.1 We write on behalf of Renwick Country Properties in response to the request for comments on the Scottish Borders Local Development Plan 2 Main Issues Report (MIR).
- 1.2 This site representation relates (in part) to site **ACARD001** which, thus far, has been excluded from the Main Issues Report.
- 1.3 The site was put forward as a potential housing site at the "Call for Sites" stage. This submission will make reference to the Planning Department's (PD) high level assessment and address why the site is indeed worthy of allocation (in addition and/or instead of some proposed sites contained within the MIR). Evidence provided will show the site's acceptability and its assistance in meeting the housing shortfall/need in Tweeddale.
- 1.4 This submission is further supported by:
 - Landscape, Visual and Capacity Appraisal
 - Illustrative Masterplan

Scope and Structure

٠

٠

٠

- 1.5 This statement reviews the current planning policy context and summarises the design process which has led to the preparation of a conceptual masterplan for the site. The remainder of this report is broken down into the following sections:
 - Section 2 Cardrona Context: Provides background information to Cardrona and the context of the proposed site.
 - Section 3 Housing Opportunity: Considers current proposals for housing land provision set out within the MIR and discusses the opportunity for the provision of housing on the subject site.
 - Section 4 Effective Land Supply Criteria: the following section outlines the Scottish Government's tests of site effectiveness and how the proposed Cardrona site meets those tests.
 - Section 5 Conceptual Masterplan: Outlines some of the key built form, landscape and movement principles. Indicative plans are provided to help illustrate how housing numbers, roads, footpaths and landscape could be accommodated.
 - Section 6 Summary and Conclusions: Sets out a review and reflection of the design development process and provides a link through to the next development stage process.



Cardrona Context

2.6

Cardrona

- 2.1 Cardrona is located approximately 3 miles east of Peebles and 3 miles west of Innerleithen, two key settlements within the Western Borders Strategic Growth Areas as identified within SESPlan (Refer to Figure 1).
- 2.2 The village is accessed via the A72 to the north, or the B7062 to the south, both offering good accessibility to Cardrona via both the private car and public transport.
- 2.3 Cardrona is approximately 15 miles or a 30 minute drive to Galashiels Train Interchange which provides services to Edinburgh and beyond. Travel time directly by car is approximately 40 minutes to the Edinburgh Bypass and a further 20 minutes into the city centre.
- 2.4 Cardrona is situated in a sustainable location as it is regularly serviced by the local public transport network. The village is serviced by four bus routes, the 62B, 363, P32 and X62 providing regular services every 30 minutes to Melrose, Innerleithen, Peebles, Edinburgh and Galashiels.
- 2.5 As a relatively new settlement Cardrona has the capacity to allow for further housing growth in the Western Borders and to take pressure off constrained settlements such as Peebles.

- Cardrona is also a relatively small settlement 2.8 with a total population of 880 recorded In the 2011 census. As Cardrona has seen limited expansion since its development in the late 1990s it has experienced limited population growth. There is an opportunity for Cardrona to expand in a respectable and sustainable manner to the existing settlement.
- 2.7 The village also boasts tourist facilities including the MacDonald Hotel and golf course bolstering local employment and facilities. The community is further serviced by a local café.
- Cardrona is situated within an area of sensitive landscape that requires consideration. This includes the River Tweed as a site of Special Scientific Interest (SSSI) and a Special Area of Conservation (SAC) as well as the wider landscape comprising the Tweed Valley and associated open countryside. These matters are reviewed in detail by the Landscape, Visual and Capacity Appraisal produced by Here + Now.



Figure 1. Site location in the Western Borders Strategic Growth Area. Source: Here + Now | urban design futures.

Historic Development

- 2.9 Cardrona is unique in the Scottish Borders as there are no other new settlements of its kind. It was created through an award winning rural village design concept by leading Architects.
- 2.10 Cardrona is the first settlement to be created in the Borders for over 200 years and was initially a major intervention in the landscape. The village was developed as part of a tourism project comprising a hotel, golf course and village. An historic hamlet was located at Cardrona Mains, where there is a cluster of C-listed buildings and which are now fully integrated within Cardrona village and softened with boundary treatment and open space.
- 2.11 Historically the only existence of Cardrona on maps included Cardrona Mains and Cardrona Hill as shown on Figures 2 and 3.
- 2.12 After development of Cardrona began in 1999, there has been minimal expansion to the settlement as its townscape has stayed relatively similar to the aerial Google Earth image from 2007 (shown in figure 4). Cardrona has not experienced significant expansion like other Borders settlements. Its development to the north and east is constrained by the Tweed River and the south is constrained by the golf course. There is therefore minimal opportunity available for expansion to the settlement beyond that proposed on the subject site.



Figure 4 Aerial image Cardrona 2007. Source: Google Earth Pro



Figure 2 Historical map of Cardrona. Source: National Library Scotland



Figure 3 Historical map of Cardrona. Source: National Library Scotland

2

Site Context

- 2.13 The subject site is located directly adjacent to the current Cardrona settlement on land south of the B7062. The site has the capacity to introduce circa 30-40 new housing units to Cardrona. It is within an area of agricultural land currently used for low level sheep grazing and contained by the hill to the south. Images of the site are shown in Figures 5, 6 and 7. The proposed site is not identified as being in a flood risk zone and sits low within the landscape.
- 2.14 Figure 8 and appended plans indicate the area shown in red is the area being considered for future housing development with the wider area retained under client control to enable any potential wider landscape measures.
- 2.15 The agricultural landform is restricted by the embankment which runs up from the rear of the subject site to a dense woodland that sits at the top of the hill. This also acts as a form of containment for the proposed housing.
- 2.16 The site is bound to the north and east by the B7062 and existing housing, to the west by 2 existing residential dwellings and to the south by a embankment towards the summit of Cardrona Hills and a tree belt.

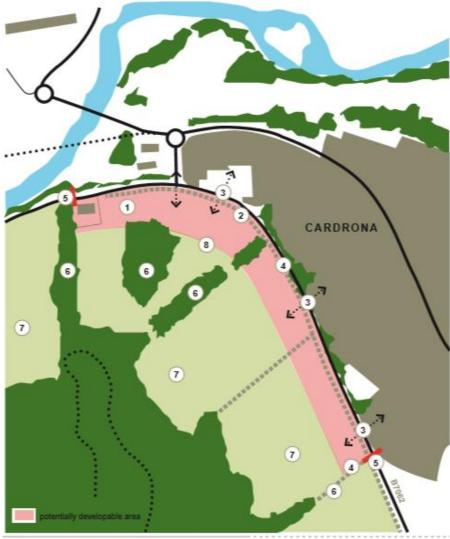


Figure 8 Potential developable area on the site. Source: Here + Now



Figure 5 north facing direction of site



Figure 6 west facing direction of site



Figure 7 east facing direction of site



Housing Opportunity

3.7

3.8

Overview

- 3.1 The scale of housing required for the Scottish Borders area is set out within SESPlan and to be updated shortly once SESPlan2 has been formerly adopted.
- 3.2 The proposed SESPlan Spatial Strategy identifies Cardrona within the Western Borders as a Strategic Growth Area (SGA) and the Northern Housing Market Area (HMA). It is also identified, at the local level by LDP2 Main Issues Report (MIR), as being within the Tweeddale Locality.

The Scottish Borders Local Development Plan (2016)

- 3.3 Housing Supplementary Guidance accommodating the Scottish Borders Local Development Plan identifies a total of 135 houses in the Northern Housing Area Markets within Peebles and Innerleithen. The most significant allocation is for 70 units at March Street Mills, in the centre of Peebles which is not yet developed.
- 3.4 It is considered that the Tweeddale locality is significantly under delivering housing sites and not keeping pace with the ever increased consumer demand. Immediate steps are required and with it allocation of further sites. The lack of clarity on specification and timing of a bridge crossing within Peebles is further adding to housing constraints in the short to medium term.

Main Issues Report

- 3.5 The identification of a site to the north of Cardrona (SCARD002) land at Nether Horsburgh as a potential "Longer Term" mixed use site indicates that the Council recognise the opportunity for further development including housing to be located in or near Cardrona.
 - In our opinion, the allocation of land to the north of Cardrona, has not fully proven to be in line within the associated SEA criteria nor be deliverable in the short to medium term. The same conclusion is also reached for the sites mentioned at Eshiels and sites identified later in this report.
 - Subject site provides a strong opportunity to provide an expansion of the settlement and at a scale which is in keeping. The opportunity is deliverable in a short time-frame (ie. 5 years) and will assist in addressing the local housing shortfall in Tweeddale.
 - The proposed site most certainly should be considered more favourably in planning terms than the potential large allocation detailed within the MIR to the north of the A72 (ref.**SCARD002**) which is considered (including by SNH) to be exposed in the landscape and with no strong relationship to the existing village.

3.9 In addition to being more suitable than the above site, (in our opinion), it again should also be seen as sequentially preferable to other local sites identified. In particular:

- Ref. MESHI001-Eshiels-200 units - Ref. MESHIE002-Eshiels-40 units

- 3.10 Ferguson Planning have reviewed the Local Development Plan 2 (LDP) and Main Issues Report (MIR). In particular the 'Growing our Economy' and 'Planning for Housing' Chapters as they both relate to the potential allocation of new housing lands for the LDP 2.
- 3.11 Prior to coming on to answering the related questions within the MIR we would make a number of observations in terms of approach or structure of the MIR report and potential improvements when producing the Proposed Plan.

Current Housing Overview

- 3.12 There is a requirement for the LDP 2 Proposed Plan to use the most recent housing dataset that emanates from the SESPlan 2 Examination/Adoption. It is expected that a clearer picture will follow in the LDP 2 Proposed Plan as at that stage the latest housing audit will have fed into the process.
- 3.13 However, as part of this consultation process, while not always directly comparable, it is important to make some observations on housing requirements, supply and whether, at the current time, there is agreement that an effective 5 year land supply exists within the Scottish Borders (as required by SPP and SESplan policy guidance).
- 3.14 There is limited value going back over data that is considered out of date or superseded. However, it is worth touching upon housing supply and completions to understand whether there is or could be an effective five year housing land supply and whether additional housing is required in the future to ensure any shortfalls are addressed.
- 3.15 The current LDP touches upon the related HNDA and a yearly delivery target of <u>492</u> homes per annum. The SESplan Supplementary Guidance (SSG) target is almost twice that.

3.16 Table 1 'Housing Land Requirement' outlines the Scottish Borders Supplementary Guidance (SG) and which was based on the SESplan Supplementary Guidance (SSG).

Table 1: Scottish Borders Housing Land Requirement

Housing Requirement	2009-2025
2009-2019	9,650
2019-2024	3,280
2025	492
TOTAL	13,422

- 3.17 The above requirement seeks the delivery of approximately <u>839</u> homes per annum. Whether one takes the HNDA or SSG it is critical to appraise whether that annual target and related effective 5 year land supply is being delivered.
- 3.18 It is noted by the Council within paragraph 5.1 of the LDP2 MIR that "a site is only considered to be effective where it can be demonstrated that within 5 years it will be free of constraints and can be developed for housing".
- 3.19 With that in mind and the aforementioned yearly requirements mentioned previously one requires to look back and understand if that has been achieved and if not what actions are going to be taken to rectify the shortfall.
- 3.20 This is clearly outlined by the Reporter in the recent SESplan2 examination. The relevant extracts are outlined:

3. Replace the final sentence of paragraph 5.11 with the following: "They will maintain a five year effective housing land supply at all times, within each Council area, measured against the five year housing supply targets. These are calculated by multiplying the annual average housing supply targets (Table 5.1) by five, and fully accounting for any deficit or surplus in completions against the housing supply target in previous years. Ferguson Planning 12

3

Any deficits arising must be added to the 5year all-tenure housing supply target to ensure that the whole target is achieved by the end of the plan period."

4. Replace the first sentence of paragraph 5.12 with the following: "Where a shortfall in the five year effective land supply is identified, sites for greenfield housing development proposals may be allocated in Local Development Plans or granted planning permission to maintain a five years effective housing land supply, subject to the following criteria:"

- 3.21 In simplistic terms, when one acknowledges the annual housing requirement and then reviews, for example, Appendix 2 - Table 9 and 10 of the adopted LDP it gives rise to significant concern regarding an effective five year land supply.
- 3.22 It shows that over the five years between 2010 and 2014/15 there was an average annual completion trend rate of some <u>367</u> dwellings per annum.
- 3.23 Further completion trends are outlined within the MIR (Table 4) and Scottish Borders Housing Audit 2018 (Table 8) for the years 2012/13 to 2016/17 showing an annual (average) housing delivery of only <u>298</u> dwellings. This indicates a fairly significant drop in housing delivery and cause for concern.

3.24 It would therefore suggest that, in annual terms, housing delivery is running at c. 65% below the required target and gives rise to significant questions as to how the current land supply can indeed be considered "effective" now or into the future. This is further confirmed with the fact that historic trends show that, on average, 43% of completions are from windfall sites.

This leads to two general conclusions:

- There is considered not to be a five year <u>effective</u> land supply
- There is a "root and branches" review required of the sites deemed to be "effective" prior to the Proposed LDP2 consultation. It would appear from a review of available documentation that the sites allocated within the current LDP are not entirely "effective" and will not meet the five year supply targets in full as sought by SPP and SESplan.
- 3.25 The forthcoming Planning Bill does touch upon further gatechecks to better understand the actual delivery of allocated sites. While this may not mean the removal of some sites it does mean that they should be moved into a non-effective/constrained or long term development opportunity.

- 3.26 Undertaking the five year effective land supply study will also require a "reality check" and full understanding of the Scottish Borders Housing Market. This, in our opinion, should lead to the allocation of further deliverable sites in areas where people wish to live, such as Cardrona.
- 3.27 These are the locations that housebuilders want to develop in and are based on consumer demand. Recent trends show that the majority of housebuilding in the Scottish Borders has been by Affordable Housing providers. While this is commended, going forward, it is vital that a significant uplift in private sector housing is delivered across the Scottish Borders.
- 3.28 Not least to provide an appropriate tenure mix but also in that the private sector housing will assist in cross funding affordable housing in that particular area. Housebuilder interest (led by the market) is often in the more affluent towns where demand far outstrips supply both for mainstream and affordable housing. It is this issue that the LDP2 must address and pro-actively plan for.

Future Housing Overview

- 3.29 Much of the LDP2 MIR quite rightly focuses on planning for the future of housing delivery in the Scottish Borders.
- 3.30 It details the future housing supply targets within it and the appended technical note for the years 2021/22 to 2030/31 and, while slightly different years, relates to the SSG land requirements detailed within the Housing Supplementary Guidance (SG).
- 3.31 However, it is ill-advised to purely focus on those second ten year supply targets (ie. 2021/22 to 2030/32) as being all that LDP2 requires to concern itself with. There is a requirement to understand whether the first five year supply targets that form part of the current LDP are in fact being delivered in full as sought by SPP and SESplan. If not and, as previously outlined in the Reporter's conclusions to the SESplan2, that shortfall must be carried forward and added to future any requirement.
- 3.32 The Housing Technical Note that informs the LDP2 MIR outlines in Table 4 what is considered to be the 'Established Land Supply (2017 HLA). There are a number of concerns when reviewing the table. The first being looking at past trends in the 'Effective (Years 1-5)' supply against the annual delivery in reality.

- 3.33 One requires greater clarity on how any sites considered "potentially effective" and "Post Year 7" have been arrived at and beyond that how the 1,827 units on constrained sites will be addressed. There is passing comment that the sites can be delivered within the plan period of LDP2. But that largely fails to address if or how the five year effective land supply, as it currently stands, will hit the target levels set? And if they are not what additional sites are being provided to ensure it is met.
- 3.34 Housing delivery analysis should be undertaken annually and local councils stepping in where shortfalls have been identified.
- 3.35 We are now into 2019 and in the fourth year of the LDP. One would therefore expect to see all the sites identified to be completed or under construction.
- 3.36 While not exhaustive Table 2 on the following page outlines housing sites identified in the LDP but which we consider likely to be constrained in whole or part.
- 3.37 Thus the need to consider additional opportunities that are likely to be more deliverable within a shorter time frame.

Table 2: Potential LDP (Adopted) Constrained / Non Effective Sites

Market Area	Reference	Unit No.	Constraints
Supplementary Guidance sites			
	SG-	100	2019 Not Started
	ACOLD011-		No Planning Permission
Berwickshire	Coldstream		Low Market Demand
НМА			Slow/Long Build Out Rate
			Access/Infrastructure
			Lower Dev. Density
			Unlikely to be started / completed by LDP 2021
	SG-	100	2019 Not Started
Central HMA	AKELSO26-		 Phase 1 requires to be built out first
	Kelso		 Access/landlocked in short term
			Unlikely to be started / completed by LDP 2021
	SG-	50	2019 Not Started
	RKELSO002-		No Planning Permission
	Kelso		Significant Access/Parking Constraints
			Listed Building / Capacity Constraints
			Unlikely to be started / completed by LDP 2021
	SG-ASELK033-	30	2019 Not Started
	Selkirk		Potential Flooding Constraints
			Unlikely to be started / completed by LDP 2021
	SG-	75	2019 Not Started
	MSELK002-		No Planning Permission
	Selkirk		Potential Flooding Constraints
			Potential Contamination from Mill
			Unlikely to be started / completed by LDP 2021
	SG-	300	2019 Not Started
	ATWEE002-		No Planning Permission
	Tweedbank		Major Transport & Utility Infrastructure
			Required
			Potential Flooding Constraints
			Environmental/Landscape Constraints
		20	Unlikely to be started / completed by LDP 2021 2010 Net Started
Western HMA	SG-	30	2019 Not Started
	MPEEB006-		No Planning Permission
	Peebles		Phase 1 requires to be built out first
			Access/landlocked in short term
			Potential Flooding Constraints
	SG-	70	Unlikely to be started / completed by LDP 2021 2019 Not Started
		70	
	MPEEB007-		 No Planning Permission / 'Live' Appeal ir
	Peebles		progress
			Unlikely to be started / completed by LDP 2021
	SG Total:	755	

LDP (Adopted)				
Sites				
	EA200-Ashkirk	20	•	2019 Not Started
			•	Marketed. No Purchaser
Central HMA			•	Low Market Demand
			•	Slow/Long Build Out Rate
			•	Access/Infrastructure
			•	Unlikely to be started / completed by LDP 2021
	MCHIR001-	60	•	2019 Not Started
	Chirnside		•	No Planning Permission
			•	Low Market Demand
			•	Slow/Long Build Out Rate
			•	Access/Infrastructure
			•	Lower Dev. Density
			•	Unlikely to be started / completed by LDP 2021
	EC2-	6	•	2019 Not Started
	Clovenfords		•	Land in Administration / Auction
			•	Flooding
			•	Unlikely to be started / completed by LDP 2021
	EC6-	60	•	2019 Not Started
	Clovenfords		•	No Planning Permission
			•	Unlikely to be started / completed by LDP 2021
	AEARL011-	120	•	2019 Not Started
	Earlston		•	Phase 1 requires to be built out first
			•	Access/landlocked in short term
			•	Landscaping / Flooding
			•	Unlikely to be started / completed by LDP 2021
	EGL17B/41/L32	270	•	2019 Not Started
	B/GL200 - Galashiels		•	No Planning Permission
	Galasilleis		•	Land in Administration / Auction
			•	Land locked (in part)
			•	Low Market Demand
			•	Access / Trunk Road
			•	Topography / Engineering
	A C A TTOO 7	40	•	Unlikely to be started / completed by LDP 2021
	AGATT007- Gattonside	40	•	2019 Not Started
	Gattonside		•	Planning Permission (no action)
			•	Sale Value Expectations
			•	Flooding
	EL16B-	7	•	Unlikely to be started / completed by LDP 2021
	Lilleasleaf	/	•	2019 Not Started
	Lincusical			Bought by Community Trust
			•	Community Garden
			•	No houses to be developed on land
			•	Unlikely to be started / completed by LDP 2021

Table 2 continued...

	EM32B-Melrose	230	•	Lower Density than specified
			•	Topography / Access (in part)
	ANEWT005-NSB	900	•	2019 Not Started
			•	Land locked (in part)
			•	Low Market Demand
			•	Access / Infrastructure
			•	Landscape
			•	Topography / Engineering
			•	School Provision
			•	Will not be completed by LDP 2021
	ASELK021-Selkirk	20	•	2019 Not Started
			•	Potential Flooding Constraints
			•	Unlikely to be started / completed by LDP 202
	AAYT0003-Ayton	20	•	2019 Not Started
			•	No Planning Permission
Eastern			•	Low Market Demand
НМА			•	Phase 1 requires to be built out first
			•	Access/landlocked in short term
			•	Unlikely to be started / completed by LDP 202
	Aeyem006-7-	132	•	2019 Not Started
	Eyemouth		•	No Planning Permission
			•	Low Market Demand
			•	Slow/Long Build Out Rate
			•	Access/Infrastructure
			•	Lower Dev. Density
			•	Unlikely to be started / completed by LDP 202
	BEY2B-Eyemouth	244	•	2019 Not Started
			•	No Planning Permission
			•	Low Market Demand
			•	Slow/Long Build Out Rate
			•	Access/Infrastructure
			•	Lower Dev. Density
			•	Unlikely to be started / completed by LDP 202
	MREST001-Reston	100	•	2019 Not Started
			•	No Planning Permission
			•	Slow/Long Build Out Rate
			•	Access/Infrastructure
			•	Contamination
			•	Unlikely to be started / completed by LDP 202
Northern	TE6B-Eddleston	30	•	2019 Not Started
			•	Low Market Demand
НМА			•	Flooding
			•	Flooding Topography/Landscape
			• •	0

	AEDDL002-	35	•	2019 Not Started
	Eddleston		•	Low Market Demand
			•	Access
			•	Topography/Landscape
			•	Density
			•	Unlikely to be started / completed by LDP 2021
Western	AWALK005-	100	•	2019 Not Started
НМА	Walkerburn		•	Low Market Demand
			•	Access
			•	Topography/Landscape
			•	Density
			•	Unlikely to be started / completed by LDP 2021
Outside	BC04B-	45	•	2019 Not Started
НМА	Cockburnspath		•	Low Market Demand
			•	Access
			•	Density
			•	Unlikely to be started / completed by LDP 2021
	IDD Sub Tota	1 2 4 2 0		

LDP- Sub Total 2,439 TOTAL 3,194

TOTAL	3,19
(SG+LDP)	

- 3.38 As we have indicatively shown there are land allocations totalling a significant 3,194 homes, 200 of which are in the Western HMA that we would question in terms of being <u>fully</u> deliverable as part of any five year effective land supply or during the lifespan of the current LDP.
- 3.39 Even if one were to take the approach that 50% of the above sites were delivered be it within the 5-10 year cycle that still results in **c.1,597 homes** not meeting the LDP's objective on housing delivery.
- 3.40 In short there are arguably a further 1,500 to 3,000 new allocations required in order to meet set targets given the constraints of existing allocated sites. An over reliance on windfall sites should not be advocated by the LDP2 but more modest and deliverable sites added to the housing supply.
- 3.41 To be clear we are not advocating in whole or part that the sites be removed but more an acknowledgment that there are more long term opportunities that are unlikely to go towards providing an effective five year land supply. Thus there is a need to provide sites that can be delivered within a 5 year period.

Proposed Allocations: Deliverability

Concerns

- 3.42 Moving forward to the LDP2 MIR and the approach in identifying new land for housing in the forthcoming LDP2. We again have some reservations regarding the approach taken in allocating certain sites and the lack of allocations within demand housing market areas and towns.
- 3.43 As noted previously we consider prior to producing the LDP2 Proposed Plan further review is required and in taking on board the outcome of SESplan2. In our opinion there needs to be an increase to compensate for the identified shortfall.
- 3.44 If that requires altering the total allocation within the Housing Market Areas then we consider that should be undertaken. Over identifying land in locations where there is not significant housing demand is counterproductive and only going to lead to housing targets not being met and pent up demand in areas where developers and people wish to live.

- 3.45 Within Table 3 below we note sites that again we would request be reviewed in greater detail in relation to their general location acceptability and overall deliverability in the short to medium term. Many of which are identified in areas where large allocations are yet to come forward and thus adding further allocations in these areas requires greater consideration.
- 4.46 The MIR notes that it will consider stand alone new settlements. It would appear that one is being looked at nearby at Eshiels. For this to be considered it requires significant evidence that such proposals are deliverable within the lifespan of the LDP. In addition to this extending existing settlements, such as Cardrona, should be seen to be sequentially preferable. Not least because the infrastructure already exists and thus has a much greater chance in being delivered.
- 3.47 We have outlined within this representation a site immediately adjacent to Cardrona that we consider capable of delivering in the short-term and that should be allocated for housing in addition to / or in place of other opportunities highlighted by the LDP2 MIR consultation paper. There is a need for sites of a modest scale (30 40 units) that are in locations that are attractive to developers; that can commence in a relatively short timeframe, and are of a scale that do not require major investment in infrastructure

Table 3: MIR Proposed / Alternative - Site Constraints

Market Area	Reference		Constraint
		No.	
Supplementary			
Guidance (MIR)			
Sites			
Eastern /	MDUNS005-	100	Landlocked/Access
Berwickshire	Duns		Flooding
НМА			Existing Undeveloped Allocations
	ACOLD014-	100	Landlocked/Access
	Coldstream		Flooding
			Existing Undeveloped Allocations
Western /	MESHI001-	200	No settlement
Tweeddale	Eshiels		Access
HMA			Infrastructure /sewerage
ΠΙΛΙΑ			Landscape / Ecology Impact
			 Unlikely to be completed by LDP2
	MESHIE002-	50	No settlement
	Eshiels		Access
			Infrastructure /sewerage
			Landscape / Ecology Impact
			Unlikely to be completed by LDP2
	SCARD002-	TBC	No settlement
	Cardrona		Access
			Infrastructure /sewerage
			 Landscape / Ecology Impact Unlikely to be completed by LDP2
	SPEEB008-	ТВС	Landlocked / Access
	Peebles	TDC	Transport Impact
	i cebies		Landscape Impact
			Infrastructure
			Unlikely to be completed by LDP2
	APEEB056-	150	Transport Impact
	Peebles		Landscape Impact
			Infrastructure
			Unlikely to be completed by LDP2
	AEDDL008-	40	Existing Undeveloped Allocations
	Eddleston		Transport Impact
			Landscape Impact
			Infrastructure
			Low Market Demand
			Unlikely to be completed by LDP2

AEDDL009-	35	•	Existing Undeveloped Allocations
Eddleston		•	Transport Impact
		•	Landscape Impact
		•	Infrastructure
		•	Low Market Demand
		•	Unlikely to be completed by LDP2
SEDDL001-	TBC	•	Existing Undeveloped Allocations
Eddleston		•	Transport Impact
		•	Landscape Impact
		•	Infrastructure
		•	Low Market Demand
		•	Unlikely to be completed by LDP2
SPEEB009-	TBC	•	Transport Impact
Peebles		•	Landscape/Environmental Impact
		•	Flooding
		•	Infrastructure
		•	Unlikely to be completed by LDP2
			· · · ·

TOTAL 675+

Effective Land Supply Criteria

Effective Land Supply Criteria

- 4.1 It is considered that the planned development of housing on the subject site is not only deliverable within a five year time frame but could help to round off development on the southern side of Cardrona. The existing topography of the landscape and natural woodland act as a natural boundary to create a strong, defensible settlement edge. Further commentary on this is provided in the following sections
- 4.2 In the Effective Land Supply, it is acknowledged not all of the sites in the audit will be effective, and it is important that the audit distinguishes effective, i.e. unconstrained sites, from those which are affected by constraints and cannot be overcome in time to contribute to the housing land requirement.
- 4.3 As shown in Table 4, the proposed site meets all of the Effective Land Supply criteria and therefore is deemed as an acceptable site to be included as a housing allocation site in the Scottish Borders LDP 2.

Table 4: Effective land supply criteria and site assessment

Effective land supply Criteria	Interpretation	Site Assessment	
Ownership	the site is in the ownership or control of a party which can be expected to develop it or to release it for development	All landowners are actively promoting the site for development and are willing to work together to achieve that aim	~
Physical	the site, or relevant part of it, is free from constraints related to slope, aspect, flood risk, ground stability or vehicular access which would preclude its development	The area of the site put forward as suitable for development is considered to be free from physical constraint as identified in the accompanying LVIA. The site is capable of being accessed from the existing road network. We believe that HSE pipeline installation safety requirements have been taken into account.	~
Contamination	previous use has not resulted in contamination of the site	The site has always been in agricultural use and there is no known contamination on the site.	~
Deficit funding	any public funding required to make residential development economically viable is committed by the public bodies concerned	The development would be financed privately with no public funding sought. An affordable housing provider may be brought in to deliver that aspect. There are no known deficits or constraints to funding the development.	~
Market ability	the site, or a relevant part of it, can be developed in the period under consideration;	The site is considered to be capable of delivering in the short- term (0-5 years) should it be allocated for housing. The client has recently sold allocated housing land in Cardrona and expressions of development interest in the subject site can be provided if required.	~
Infrastructure	the site is either free of infrastructure constraints, or any required infrastructure can be provided realistically by the developer	It is understood that water / drainage capacity is available in the existing network. Utilities infrastructure and any road improvements that may be required to serve the development can realistically be provided by the developer.	~
Landuse	Housing is the sole preferred use of the land in planning terms	The request for this site to be allocated as housing is the sole purpose of this representation.	~

Cardrona

Site Reference	Site na	-	Settlement	RGA	Proposed Use	Indicative Cap	acity	На	MIR status
ACARD001	South of	f B7062	Cardrona	Western	Housing	30-40		3.5	Excluded
Initial assessme	nt								
Floodrisk	SAC	SPA	SSSI	Ramsar					
N/A	N/A	N/A	N/A	N/A					
Initial assessment	summary								
 The site is w 	ithin the Twe	ed Valley Spe	cial Landscape Ar	ea.					
The River Tw	veed has a nu	mber of local	environmental d	esignations e.g. S	SSI, SAC, however none withi	n the proposed site i	dentified for ho	using dev	elopment.
• SEPA 1 in 20	0 year flood r	mapping show	vs no likelihood o	f river or surface v	water flooding. There are no	water courses on the	e site.		
Background Inf	ormation								
Minerals and coal		Prime Quality	Agricultural Lan	d Current use	Planning history reference	es			
N/A	N/A	-	cent to site	Greenfield	As part of the original Golf c		ent (97/05665/R	EM).	
					The site (ACARD001) was co	nsidered as part of the	Housing SG.		
					There have been no site spe	cific applications on the	e site.		
Accessibility an	d sustainat	oility assess	ment						
Access to public t	ransport	Access to	employment	Access to se	rvices Wider biodiver	sity impacts S	ite aspect		
Good	-	Go		Good			-		
Accessibility and su	ustainability	summary							
The site is located i	n a sustainab	le location an	d is close to the s	trategic public tra	insport network. The site is s	erviced by a bus rout	te that runs alon	ng B7062 ⁻	through the bus
stop at Cardrona N	lains going bo	oth directions	is located directly	opposite the site	e. The main bus stop located	at Cardrona Shop is	located within a	few minu	utes' walk from t
site, providing a reg	gular connect	ion to Peeble	s, Innerleithen, N	lelrose, Galashiels	and Edinburgh. The hotel, g	olf course and servic	es provided ade	quate em	ployment
opportunities and i	ts close proxi	mity to Peebl	es ad Innerleithe	n, also provide fur	ther opportunities.				
Local impact an	d integrati	on assessm	ent						
Conservation area	Open s		ted Buildings	Scheduled Mor			Archaeology	Garder	n and designed
N/A	N/A		djacent to site	N/A	N/A	\	Adjacent to site		N/A
Local impact and in	-	-							
	a diract imma	ct on ovicting	historical huildin	as in Cardrona					
The site will have n		-		-					
		-		-	that there may be archaeolog	gical issues, an archa	eological impact	t assessm	ent may need to

Over 200 metres?

Over 12 degree slope?

Wild land

Landscape summary

NSA

The character of the landscape established a setting which due to its undulating landform and associated treebelts/pockets can absorb further development. The development site offers strong back-clothing, and the shelter belt and forestry plantation associated with the site and within the landscape context which forms landscape compartments in this undulating landscape.

These actions may increase the existing landscape's capacity for development or enhance the existing environment for both the settlement and its context.

Planning and infrastructure assessment

SLA

Physical access/road capacity

The development of the site will impact on the location of 30 mph speed limit, however this offers an opportunity to provide improvements to road safety measures. The B7062 road that runs between Cardrona and the site provides a connecting route to the surrounding area. The scale of development is respectful of the village setting and the limitations of the road.

Right of way	TPOs	Contaminated land	Water supply	Sewerage	Gas Supply	Education Provision
	N/A	N/A	Available	Available	Available	Good

Planning and infrastructure summary

It is acknowledged that a Transport Assessment will be required to assess the capacity of the B7062 road and its use as a housing access.

Development of the site may require improved safety measures to be implemented on the B7062 road, including pedestrian crossing, street lighting and extension of the 30mph speed limit.

The site is in a sustainable location as it is in close proximity to public transport networks.

Any upgrade top the infrastructure would be undertaken by the developer.

Overall Assessment

MIR Status	Overall assessment	Site Capacity
Excluded	Acceptable	30-40
Constant and		

Conclusions

The site comprises a large grassland located to the south of the B7062 in Cardrona. The landscape of the site is characterised by a gradual incline from the road up towards Cardrona Hill. Due to the difficult topography, development potential of the site is limited to the section following the B7062 edge.

The site is within the Tweed Valley Special Landscape Area, however there is none in the proposed development site.

New landscape treatment of the new southern extents of Cardrona settlement should be positively incorporated.

Landscape buffers will be required and the long term maintenance of the landscaped areas must be addressed; Refer to Landscape Appraisal provided.

In conclusion, it is not considered that there are any insurmountable planning issues, which cannot be overcome through mitigation. Therefore, the site is deemed acceptable as a preferred housing site allocation.

Tweed Valley Forest Park Cardrona



Conceptual Masterplan

5.1 This section sets out the key policy-related and physical features in Table 5 that have been identified throughout the report. From these features opportunities and constraints that will help shape and guide a masterplan have been highlighted and interpreted by indicative masterplans of how the site may be developed.

Contextual Analysis	Key Features	Opportunities/ Constraints
Strategic and Local Setting	 Subject site near an established residential development across the B7062. The site is located along the south of the B7062 and would strengthen and round off the settlement southern boundary. 	 Provide development that is in keeping with the residential areas of Cardrona. The proposed site is not identified as being within a flood risk area.
Topography and Landscape	 The majority of the site gradually slopes towards the Tweed. The shelterbelt/woodland along the southern boundary provides screening from Cardrona Hills. Traditional stone wall runs along the northern edge of the site. 	 Ensure development layout responds directly to the need for levels on the site to be addressed. Contain development towards the B7062, as the land slopes steeply upwards, development will need to be carefully designed to respect the topography. The site is identified as a Special Landscape Area, therefore it is essential that any development is sensitive and respectful of the surrounding area. Provide additional screening on the northern boundary following the B7062 to enable reduced views from the road.
Townscape and Connections	 The site is accessed via the north through the A72 or the B7062 from the south. The townscape is traditional of built form found within the Scottish Borders. 	 Introduce properties that have front gardens and stone wall boundary treatments. Provide a new pedestrian access point from the site into the existing village and The Green. Provide new pedestrian footpaths and street lighting along B7062 as traffic calming measures. Extend the 30mph speed limit to Cardrona Way Junction. Ferguson Planning 23

Table 5. Outlining constraints and opportunities on the site

- 5.2 The following masterplan (Fig.9) layout outlines how the proposal can be developed in response to the key opportunities and constraints of the site. The indicative layouts focus on how a development would respond to the fabric of the existing village and the topography.
- 5.3 The layout shows a density of approximately 30-40 dwellings. This density level enables the site to deliver affordable housing as part of the development and introduce enough development in order to shape the southern settlement boundary of Cardrona. This latter point is encouraged by the Border Council's SPG Placemaking and Design (2010) on the design and guidance for '10-49 houses on or near settlement edge.'
- 5.4 The density and location of the development also responds to criteria set by Policy PMD2 Quality Standards of the Scottish Borders Local Development Plan, which stipulates that a development should be of a 'density appropriate to its surroundings'.



Figure 9 Indicative masterplan of proposed site and its integration into the existing village. Source: Here + Now



Summary and Conclusions

Summary

- 6.1 It is positive that the LDP2 MIR has identified 6.5 the Cardrona area as being suitable for expansion. However, we consider the identified location on the opposite side of the A72 to be misguided. The subject site is considered the more logical area in terms of 6.6 growth and relationship with the existing settlement.
- 6.2 A masterplan solution has been provided which explores the housing potential of the site and sets out a vision for a new housing development south of B7062 to create a strong, defensible settlement edge to 6.7 Cardrona. This proposal responds to the existing landscape characteristics of the local area, and provides a design solution to accommodate approximately 30-40 new residential dwellings.
- 6.3 The Site Assessment identifies the B7062 as separating the proposed development site to the existing Cardrona village. However, the proposed development will create a continuous extension of the already existing village that will respect the character and landscape of the surrounding area as shown in the proposed Masterplan.
- 6.4 The development of the proposed site would be incorporated within the existing character of Cardrona and would therefore create an extended settlement boundary that is natural and appropriate.

- The proposal also can assist in creating a new 6.9 gateway to Cardrona from the East and West as well as traffic calming measures along the B7062.
- The development would create a safer pedestrian environment as the housing development is likely to require increased safety measures to be implemented along the B7062, such as the earlier introduction of the 30mph speed limit and, pedestrian footpaths and street lighting.
- There are no protected trees on or adjacent to the site and there are no international or national designation constraints associated with the site. The site is located within the Tweed Valley SLA and it will be important to respect the landscape setting through appropriate location and density of housing as well as though the implementation of robust landscaping and structure planting, as mentioned and shown within the Landscape Appraisal.
- 6.8 The opportunity is one which is considered deliverable in a short time-frame given housing demand in this part of the Borders. Cardrona is a popular village in which to live, mainly due to its countryside setting combined with excellent public transport links to both Edinburgh and the central and southern Borders via the A72. It is important that land allocations are made in sustainable and sought after locations.

- It is possible for the new housing development to be absorbed into the landscape successfully through strong landform, ensuring field patterns and tree and hedgerow cover are integrated respectfully. Careful consideration of the landscape ensures the new development doesn't appear too elevated in relation to the existing settlement.
- 6.10 The PD outlined, in the review of the subject site, previous comments made by the Reporter during the current LDP review.
- 6.11 This process should be about looking at new sites afresh and appraising them on today's requirements and associated evidence.
- 6.12 One also needs to take account of the potential contradiction in how other sites have been reviewed. For example, a possible large allocation (SCARD002) on the opposite side of the A72 has been indicated at Cardrona and to which we believe would have a far more significant impact on the landscape and with no real relationship with the existing settlement.
- 6.13 This is confirmed when one reviews the LUC development appraisal undertaken on behalf of the PD. It comments that it is *not directly related to the settlement* and that the site is highly visible and could potentially effect the Special Landscape Area.

Conclusions

- 6.14 Ferguson Planning believes the MIR does not currently provide enough land for housing in the Western Borders Strategic Growth Area. It also proposes to allocate a number of sites in unsustainable positions.
- 6.15 It is considered that the subject site should be included in any future provisions for housing land within Local Development Plan 2 and for approximately 30-40 houses. We believe that the site offers a strong opportunity for residential development by:
 - Being located within close proximity to the original core of Cardrona Village, and in close proximity to the bus stop and village centre.
 - Occupying only the lower part of the site immediately adjacent to the existing housing and avoids the higher, more visible part of the site.
 - Having no direct impacts on the River Tweed and there is no flood risk associated with the site.
 - Providing a logical extension and natural rounding off to the settlement boundary towards the south of the village. Development which is close to rear of houses opposite the B7062 would be less dense to respect and reflect existing character.

- Being visually contained by existing tree belts to the south east and by housing and by further tree belt to the north-west.
- Offering a housing land opportunity that is in a sought after location to live.
- Creating a focal point at this location/junction through a Gateway to Cardrona and to reduce traffic speed on the B7062 including footpath links to the surrounding countryside and around the village.
- Providing a footpath route that can be integrated, offering an off road walking and biking route which links into the wider Core Path network.
- Providing an opportunity to increase the affordable housing supply in the village alongside market housing. This site would provide an excellent opportunity to work with Scottish Borders Council /Eildon HA to provide a further phase of Affordable Housing units at this location. There is known further demand for all tenures in the Peebles Housing Market Area.
- Being viable and deliverable within the 5year plan cycle

Response to MIR - Question 7: Do you agree with the preferred options for additional housing sites? Do you agree with the alternative options? Do you have other alternative options?

We disagree with the preferred site allocations set out within the MIR and contend that there is a need to identify further appropriate housing land opportunities with the Western Borders area to ensure that demand is met and pressure on Peebles is reduced. The site at the south of Cardrona provides a short term and deliverable site that can contribute to the provision of additional units (30-40).







Scottish Borders Council Forward Planning Team Council Headquarters Newtown St Boswells Melrose TD6 0SA

22 January 2021

Dear Sir/Madam,

REPRESENTATIONS TO LOCAL DEVELOPMENT PLAN 2 (PERIOD 2021-2026) – PROPOSED PLAN CONSULTATION

Introduction

Ferguson Planning has been instructed by Renwick Country Properties to prepare a representation to the consultation currently being conducted by Scottish Borders Council upon the Proposed Local Development Plan (PLDP2).

Renwick Country Properties interest relates primarily to their land lying to the south of the B7062 at Cardrona, which is identified on the appended Location Plan. The site is known to the Planning Authority as "ACARD001 land south of B7062". The site has capacity for circa 30-40 no. new dwellings to contribute towards the housing land supply for the Borders. It is noted that the site is not proposed to be allocated for housing development within the Proposed Local Development Plan despite promoting the site within the Call for Sites Consultation in August 2017.

Site Details

The site is located on land west of Cardrona village. It extends to approximately 3.5ha and is in agricultural grazing use. The site sits adjacent to the Development Boundary defined for Cardrona and is considered to benefit from close proximity to existing amenities and infrastructure serving the village. Future occupants of new homes would be within walking distance of Cardona and the local provision therein. The site shares a location with the rest of Cardrona to the south of both the River Tweed and the A72. Safe and convenient vehicle access is available to the B7062 public road. Development of the site would utilise existing infrastructure and is unlikely to pose any road safety risk.

Ferguson Planning Ltd Main Office: Shiel House | 54 Island Street | Galashiels | TD1 1NU NI Office:

61 Moyle Road | Ballycastle | Co. Antrim | BT54 6LG







Cardrona is located approximately 3 miles east of Peebles and 3 miles west of Innerleithen, two key settlements with the Wester Borders Strategic Growth Areas as identified within SESPlan.

The Village is accessed via the A72 to the north, or the B7062 to the south, both offering good accessibility to Cardrona via both the private car and public transport. Cardrona is approximately 15 miles or a 30 minute drive to Galashiels Train Interchange which provides services to Edinburgh and beyond. Travel time directly by car is approximately 40 minutes to the Edinburgh Bypass and a further 20 minutes into the city centre.

As a relatively new settlement, Cardrona has the capacity to allow potential housing developments in the Western Borders to take pressure of larger or constrained settlements such as Peebles. The village was originally developed as a tourism project therefore the MacDonald Hotel and golf course provide an important local economic driver and leisure facilities to the area. The existing community is further serviced by a local café that acts as a central hub.

Cardrona is situated within an area of sensitive landscape that requires consideration. This includes the River Tweed as a site of Special Scientific Interest (SSSI) and a Special Area of Conservation (SAC) as well as the wider landscape comprising the Tweed Valley and associated open countryside. These matters are reviewed in detail by the Landscape, Visual and Capacity Appraisal produced by Here + Now.

Opportunity

The site was excluded from the proposed allocations. The published assessment has been copied below:

Overall assessment

PP status	Overall assessment	Site capacity		
Excluded	Unacceptable	75		
A 1 1	•			

Conclusions

The site was submitted as part of the MIR public consultation. The site has good access to public transport, services and employment.

This site is unacceptable as it is constrained in terms of archaeology and landscape. Cardrona has already seen substantial residential development in recent years. A site at this location was previously considered by the Local Plan Reporter who considered the objections into the Finalised Local Plan 2005 and who stated that development should not extend south of the B road. The Reporter also commented that "The new building frontage would be obvious to those passing through on this road, as it would form what would be essentially ribbon development ... far from improving the character of the road, I consider that this would be very unwelcome and out of character on what is essentially a very scenic rural road, not a housing access."

It is also noted that at this time, Cardrona already benefits from an undeveloped mixed use allocation, site MCARD006 for 25 units.

Therefore, in conclusion the site will not be included within the Proposed Local Development Plan.

Ferguson Planning Ltd Main Office: Shiel House | 54 Island Street | Galar

Shiel House | 54 Island Street | Galashiels | TD1 1NU NI Office:

61 Moyle Road | Ballycastle | Co. Antrim | BT54 6LG





W www.fergusonplanning.co.uk



The site represents an opportunity to deliver new housing in Cardrona while retaining and respecting the spatial strategy that has informed development of the village hereto. The north-west boundary of the site is defined by an existing dwelling, which (together with the site) is enclosed by an established and mature tree belt – trees exceeding 6 metres in height. This represents a distinct landscape feature enclosing the proposed urban area.

The south-east boundary of the site follows existing field boundaries. However, an established tree belt to the west runs to within 130 metres of the public road. It is considered appropriate and desirable in both planning and landscape terms to extend the coniferous tree belt to the site's east boundary shared with the public road. The extended tree belt would create a distinct landscape feature enclosing the Development Boundary and developed area of Cardrona. Further backland development is precluded by land rising sharply beyond the west of the site.

It is noted that sites SCARD002 and MCARD006 have been allocated for mixed use development, both of which appear to be housing-led. We have not been able to understand the refusal to propose allocation of the site (ACARD001) on landscape grounds when SCARD002 sits significantly more exposed. Development of SCARD002 would be clearly visible and visually dominant to all passing traffic on the A72 as well as all walkers on the banks of the Tweed.

Development of ACARD001 would give rise to much less significant landscape impacts than SCARD002. While new dwellings would be visible to passing traffic on the B7062 – as well as perhaps some existing dwellings on Govan's Way and Plumerknowe Gardens – no views of the development would be possible from either the A72 or the River Tweed and would be altogether less conspicuous than the proposed allocations. Site ACARD001 is considered to be sequentially superior to both the sites proposed for allocation in Cardrona as well as a number of other sites in the Tweed Valley.

SCARD002 lies distinctly detached from the main body of Cardrona's developed area. In addition to sitting on the north bank of the River; SCARD002 also lies beyond the A72 to the north. Development of SCARD002 would fundamentally alter the existing spatial strategy for Cardrona which has largely contained development south of the River Tweed and entirely contained development south of the A72. This site represents a definitive departure from the spatial strategy. By contrast ACARD001 lies south of both the River Tweed and A72 and is considered to benefit from a significantly better relationship with Cardrona than SCARD002.

SCARD002 is not served by any existing infrastructure and requires substantial land preparation (e.g. access roads, water supply, electricity supply, surface water discharge)

Ferguson Planning Ltd Main Office: Shiel House | 54 Island Street | Galashiels | TD1 1NU NI Office:

61 Moyle Road | Ballycastle | Co. Antrim | BT54 6LG







prior to any new dwellings being delivered on-site. The proposed allocation summary identifies that upgrade of the local wastewater treatment works and installation of new capacity is a possibility. It is considered to be very unlikely that new housing completion can be delivered on the SCARD002 site within five years.

In contrast, ACARD001 is considered to represent a modest expansion of the existing settlement that complements the existing scale and setting of Cardrona. Development of the site can be delivered without the need for extensive new infrastructure to enable completion of new homes. Therefore, it is considered likely that new dwellings could be completed on-site within five years.


It is accepted that the Planning Authority may be committed to the strategic development of SCARD002 – however this should be understood as a long term project extending for a significantly longer period than five years. Within this context, allocation and development of ACARD001 would help to deliver new dwellings locally in the short term to cover the lead-in period prior to completion of the first new dwellings allocated on the SCARD002 site.

The comments of the Planning Authority in relation to the Reporter's assessment are noted. However, it should be noted that these comments were made in the course of the Examination of the currently adopted LDP and are to be read in that holistic context. It is considered that this representation has addressed the substance of the comments, notably the limited visual impact of the proposal and the consistency of the proposal with development patterns found throughout the Scottish Borders.

The case for the allocation of ACARD001 is considered to be supported by the shortfall in Housing Land Supply set out in Appendix 2. Over 8,900 new homes which were assigned to the Borders for delivery before 2024 in SESPlan (adopted 2013) have not been built as of January 2021. It is considered that much more substantial volumes of housing will have to be delivered locally this decade and going forward. Allocation and development of the site can assist in delivering new homes and ensuring an effective supply of land for housing is maintained in the Borders, per the responsibility of the Planning Authority.

Peebles and the rest of the Tweed Valley have now been established as an area of notably high demand for housing within both the Borders and more widely in Scotland for a number of decades. Peebles is one of the oldest Royal Burghs in Scotland and has attracted significance dating as far back as the High Middle Ages. Today, the town centre continues to be visibly vibrant and economically performing well; defying trends locally, nationally, and across the economically developed world. Good transport links to Edinburgh along the A703 have helped reinforce the attractiveness of the town and

Ferguson Planning Ltd Main Office: Shiel House | 54 Island Street | Galashiels | TD1 1NU NI Office:









maintain a diverse and energetic local community.

The high demand for housing in the Tweed Valley extends beyond Peebles into both Cardrona and Innerleithen. Delivering new housing on-site can help to service that existing demand while maintaining the character and spatial strategy that have helped to ensure Cardrona has developed as an attractive and well planned village. Importantly, our client has attracted serious interest from a developer who are interested in incorporating the site into their workstream. The appended analysis of the local Housing Land Supply demonstrates that many sites have struggled to attract interest of this kind. The site is not at risk of flooding and development is considered to not give rise to any unacceptable impacts on infrastructure or local services.

Conclusion

We consider that the site should be allocated for housing with an estimated capacity of 30 - 40 homes in Local Development Plan 2. There are no natural or pre-existing constraints to on-site development and housing could be delivered within the LDP period, if allocated.

The site is located in a sustainable location. It is within walking distance of a bus stop that provides regular bus services to Edinburgh, Galashiels, and Peebles. Occupants of new dwellings would be within walking distance of the village cafe and village hall. The plentiful very high quality cycling opportunities available in the hills enclosing the Tweed Valley from both north and south would be available to new residents. Additionally the Core Paths linking Cardrona to both Peebles and Innerleithen enable safe cycling to access the amenities provided in both towns.

The site is considered to be well related to Cardrona, in which new housing is in high demand. The wider significance of the site within the Tweed Valley which is a location sought after across the Edinburgh and South-East Scotland City Region and Scotland should be recognized in completing preparation of the Proposed LDP.

The site presents a suitable opportunity for delivering well considered, sustainable development in an area of high demand for housing. It is respectfully requested that the site is allocated for housing development.

Ferguson Planning Ltd Main Office: Shiel House | 54 Island Street | Galashiels | TD1 1NU NI Office:

61 Moyle Road | Ballycastle | Co. Antrim | BT54 6LG







It is considered that sufficient information to address previous concerns has been included to enable the Planning Authority to allocate the site. However, further technical studies can be undertaken and would be, in any event, as part of the development management process. If you require anything further then please do not hesitate to contact

Yours Sincerely

Ferguson Planning

Ferguson Planning Ltd Main Office: Shiel House | 54 Island Street | Galashiels | TD1 1NU NI Office:

61 Moyle Road | Ballycastle | Co. Antrim | BT54 6LG







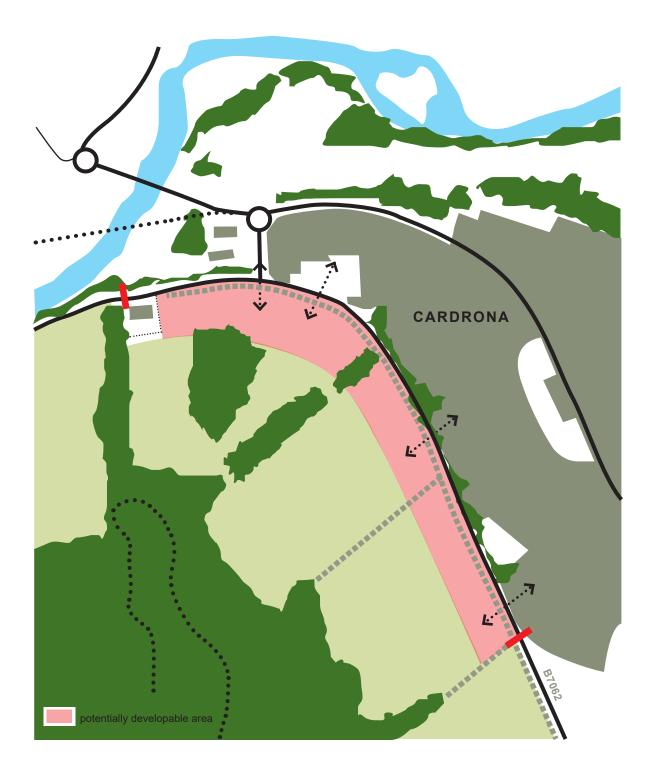
APPENDIX 1

Supporting Plans

Main Office: Shiel House | 54 Island Street | Galashiels | TD1 1NU NI Office: 61 Moyle Road | Ballycastle | Co. Antrim | BT54 6LG







APPENDIX 2

Description	Figure	Calculation	
Scottish Borders Housing Land Requirement	(a)	12,930	
(2009-2024) ¹			
Length of period (years)	(b)	15	
Annual housing requirement	(c)	862	(a)/(b)
Annual housing requirement (2009-2019) ²	(d)	965	9,650/10
All tenure completion 2009-2019 ³	(e)	3,959	
Completed years	(f)	10	
Remaining residential requirement	(g)	8,971	(a)-(e)
Years remaining ⁴	(h)	5	
Revised Annual housing requirement	(i)	1,794	(g)/(h)
5 year requirement	(j)	8,971	(i) x 5
SBC-claimed effective supply	(k)	3,679	
Audited effective supply ⁵	(I)	2,351	
SBC-claimed number of years supply	(m)	0.41	(k)/(j)
Audited number of years supply	(n)	0.26	(I)/(j)
Audited housing shortfall	(o)	6,620	(j)-(l)

Analysis of Housing Land Supply in the Scottish Borders 2009-2026.

Policy 5 of SESPlan 2013 establishes the housing supply targets for the Edinburgh and South East Scotland City Region. The supporting information and supplementary guidance to the Policy establish supply targets for each local authority area, including the Borders.

Over the period 2009-19, 9,650 new dwellings should have been completed in the Borders. However, the number of units delivered during that period totals 3,959. While it is accepted that excluding sites which the Planning Authority has pursued development of, from the suite of sites proposed for housing allocation would be counterproductive; it is clear that more needs to be done to maintain an effective supply of land for housing and deliver new homes in the Borders.

Ferguson Planning have presented a suite of sites in this consultation which are well related to existing settlements, arterial transport routes, and utilities infrastructure. It is considered that sustainable development of these sites can deliver much needed new homes and assist in redressing under delivery of housing in the period 2009-19.

Notes

- 1. Figure from Table 3.1 of SESPlan: Housing Land Supplementary Guidance November 2014.
- 2. Figure from Table 3.1 of SESPlan: Housing Land Supplementary Guidance November 2014.
- 3. Completion figures sourced as follows:
 - 2016-19 copied from SBC's Housing Land Audit 2019.
 - 2010-15 copied from Table 7.1 (second column) SESPlan2: Housing Background Paper October 2019.
 - 2009 extrapolated from Table 7.1 (third column) SESPlan2: Housing Background Paper October 2019.
- 4. Years remaining as per PLDP under examination (to 2026) as opposed to adopted SESPlan date (to 2024).
- 5. Large sites included within the Effective Supply by the Planning Authority have been assessed for deliverability; analysis supplied in Excel Spreadsheet. SBC figure for small sites has been accepted and is not included in analysis (Excel Spreadsheet).

Borders Housing Land Supply Summary

	SBC claimed supply	Audited effective supply	Discrepency
BERWICKSHIRE EFFECTIVE SUPPLY	781	480	301
CENTRAL BORDERS EFFECTIVE SUPPLY	1788	970	818
NORTHERN BORDERS EFFECTIVE SUPPLY	482	279	203
SOUTHERN BORDERS EFFECTIVE SUPPLY	35	29	6
TOTALS	3086	1758	1328

BERWICKSHIRE

Site No.	Site Name	No. of units	Deliverable?	N. U. D.	0. U. D	. Comment	Context and C
BAY1	AY1A Beanburn and AAYTO003 Lawfield, Ayton	4	9 Yes	Q	9	Development already initiated on-site and completions recorded; 40 owned and to be developed by Berwickshire Housing Association	
							Site of former highly likely ar 01/2021; Plan
						Land contamination identified on-site and no detailed approval as	18/01501/PPF
BAY6	`		6 No	()	6 of 01/2021; site is not deliverable within 5 years	submitted as of
BB27	ABIRG003 Land east of Birgham		5 Yes	Į.	5	10 Development already initiated on-site and completions recorded	
							Site has been
							Local Plan 201
BBU1	ABURN003 Lyall Terrace II, Burnmouth	1	0 No	()	10 No planning permission granted as of 01/2021	planning perm Owned and to
BCH2	BCH7B South of Erskine Road, Chirnside	5	0 Yes	25	5	25 Development already initiated on-site and completions recorded	Association
BCH20	Redundant Buildings and Store, Southfield		6 Yes	I.	5	1 Development already initiated on-site and completions recorded	
DCU20	Currentill		0.04-	,		No planning permission granted as of 01/2021; no evidence of	No document
BCH30	Crosshill		8 No	()	4 developer involvement; and SBC has not identified owner.	locally and site Planning Perm
						Springfield Properties own site and are actively pursuing	new dwellings
BCH31	MCHIR001 Comrades Park East	6	0 Yes	()	57 development	conditions dis
						Undeveloped portion of site appears to be abandoned; no	Consents dati
DCC7		-	4 1	24	-	evidence of existing developer involvement; and SBC has not	have not beer
BCC7 BCC8	BCO4B Ladyhall Road, Cockburnspath Former Foodmarket, Cockburnspath		4 No 4 Yes	20	2 2	16 identified owner.2 Development already initiated on-site and completions recorded	abandoned.
Deco	ronner roodmarket, cockburnspath		4 105	-	<u>-</u>	2 Development aready initiated on-site and completions recorded	
						No evidence of existing developer involvement and SBC has not	Consent datin
BCC9	BCO10B West of former A1, Cockburnspat	h 2	8 No	()	8 identified owner.	not been impl
BCI32	BCL12B The Firs, Coldingham	1	0 Yes	()	6 6 no. identified units appear to be deliverable	5 no. dwelling half of site
DCIJZ	belizb me ma, columpiam	Τ.	0 103	· · · ·	5	o o no. Identifica unito appear to be deriverable	Planning Perm
BCI33	BCL2B Bogangreen, Coldingham	3	6 No	()	12 No extant planning permission on-site	appears to ha
BCS2	BCS3A Gaurds Road, Coldstream		1 Yes	24	1	7 Development already initiated on-site and completions recorded	
BCS23	72 High Street, Coldstream		5 Yes		1	1 Development already initiated on-site and completions recorded	
zRO19	zRO19 Trafalgar House, Coldtream		1 Yes)	1 Development already initiated on-site and completions recorded	
BCS43	BCS5B West Paddock, Coldstream ACOLD004 South of West Paddock,	4	0 Yes	40	J	29 Development already initiated on-site and completions recorded	
BCS52	Coldstream	4	9 Yes	18	3	31 Development already initiated on-site and completions recorded	
						No planning permission granted as of 01/2021 and no evidence of	
BCS54	ACOLD0011 Hillview North 1, Coldstream	10	0 No	()	10 developer involvement.	
						Development already initiated on-site and completions recorded;	
BD2	BD4B Todlaw Road, Duns	10	1 Yes	74	1	27 owned and developed by Berwickshire Housing Association Development already initiated on-site and completions recorded;	
BD26	BD20B Bridgend, Duns	0	3 Yes		5	consent appears to exist for 85 no. units total – 80 units to be 88 delivered	Planning Perm and 19/00382
0020	שבסט שומצרות, שנווא	9	5 163		,		ana 19/00362

d Constraints

her Ayton Garage; land contamination of and has not been remediated as of lanning Permission in Principle PPP granted consent for 9 no. units on L; no application for detailed approval as of 01/2020.

en allocated since adoption of Consolidated 2011; as of 01/2021 no application for ermission has been made on site. to be developed by Berwickshire Housing

nted understanding of landownership site may be landlocked.

rmission 18/00147/FUL granted for 57 no. ngs in 10/2019; developer taking forward discharge

ating from 2003 identified on-site which een implemented; site appears to be .

ting from 2004 identified on-site which has pplemented; site appears to be abandoned. ings approved under 17/01440/PPP in west

ermission in Principle 09/00757/OUT have now lapsed

rmissions 17/00994/FUL, 17/00993/FUL, 82/FUL.

				No planning permission granted as of 01/2021 and no evidence of	0 11
BD69	BD12B Berrywell East, Duns	64 No	0	10 developer involvement. No planning permission granted as of 01/2021 and no evidence of	site 04/2007 Planning Appl
BD78	BD200 Langton Edge, Duns	20 No	0	10 developer involvement. Planning Permission 17/01710/FUL has been granted and lawfully	04/00726/OU
BD86	ADUNS010 Todlaw Playing Fields, Duns	49 Yes	0	21 initiated.	30 no. units
BD87	RDUNS002 Duns Primary School	45 No	0	No planning permission granted as of 01/2021 and no evidence of 5 developer involvement.	
0001	ADUNCO22 Couth of Forlando dour Dung	60 No	0	No planning permission granted as of 01/2021 and no evidence of	
BD91 BL405	ADUNS023 South of Earlsmeadow, Duns Site adjacent to Pouterlynie Park, Duns	60 No 5 Yes	0 4	20 developer involvement.1 Development already initiated on-site and completions recorded	site in 09/201
DL405	RDUNS003 Chicken Hatchery, Clockmill,	5 165	4		Planning Pern
BL478	Duns	21 No	0	10 No extant planning permission on-site	now lapsed
				No planning permission granted as of 01/2021 and no evidence of	f Site is adjacer
BEC2	AECCL001 Main Street, Eccles	5 No	0	5 developer involvement.	under Plannin
BL530	BEC4B Cherryburn, Eccles	7 No	0	No planning permission granted as of 01/2021 and no evidence of 7 developer involvement.	developers
BLJJU	BEC4B Cherryburn, Eccles	7 110	0	Landowner has not been identifed; site appears to have been presented as second phase of development completed 10+ years	·
				ago; unlcear whether remaining capacity exists on implemented	Site appears t
BE18 BEY3	BEY15B Gunsgreenhill, Eyemouth BEY1 Barefoots, Eyemouth	132 No 20 No	73 0	11 consent.0 Planning Authority accepts site is not deliverable	Park
DETS	BETT Bareloots, Eyemouth	20 100	0	0 Flamming Authority accepts site is not deliverable	Planning Pern
BEY43	BEY2B Acredale Farm Cottages, Eyemouth	138 Yes	62	30 Development already initiated on-site and completions recorded No planning permission granted as of 01/2021 and no evidence of	dwellings on-s
BE44	AEYEM006 & AEYEM006	132 No	0	10 developer involvement. No planning permission granted as of 01/2021 and no evidence of	f Planning Appl
BE49	REYEM002 Former Eyemouth High School	90 No	0	32 developer involvement. Planning Permission 13/00332/FUL appears to have expired	site 04/2007 Planning Auth
BGA7	BGA1 West Gavinton	54 No	0	12 without lawful initiation	development
BGO27	BGO9D Larger Glebe, Gordon	18 No	0	No planning permission granted as of 01/2021 and no evidence of 6 developer involvement.	
BGO31	Specialist Laminates Ltd, Gordon	7 No	0	Planning Permission in Principle 15/00189/PPP appears to have 7 expired without lawful initiation	Planning Appl 07/2019
	'			No planning permission granted as of 01/2021 and no evidence of	-
BGR1	AGREE006 Marchmont Road II, Greenlaw	60 No	0	5 developer involvement. No planning permission granted as of 01/2021 and no evidence of	developers
BGR24	BG200 Marchmont Road, Greenlaw	25 No	0	5 developer involvement.	
					Planning Pern appears to ha
	AGREE004 North of Edinburgh Road,		_		confirm whet
BGR25	Greenlaw MGREE001 South of Edinburgh Road,	15 No	0	10 No extant planning permission on-site	have retained
BGR29	Greenlaw	6 No	0	0 Planning Authority accepts site is not deliverable No Matters Specified in the Conditions of Planning Permission in Principle 16/01360/PPP have been discharged; therefore site	Planning Appl
BGR30	Poultry Farm, Greenlaw	38 No	0	10 cannot be considered deliverable at this stage. No planning permission granted as of 01/2021 and no evidence of	dwellings) has
BH10	BHU2B Rose Bank, Hutton	11 No	0	5 developer involvement.	

oplication 07/02400/FUL was withdrawn on-7 oplications 03/00719/OUT and OUT were previously withdrawn on-site ermission 17/01710/FUL grants consent for s

pplication 18/01635/FUL was refused on-2019

ermission 09/01660/FUL appears to have

cent to but beyond development approved ning Permission in Principle 04/00181/OUT. nsport are likely to be owners of site not

s to lie (undeveloped) east of Gunsgreen

ermission 06/02286/FUL approves 122 no. n-site

oplication 05/01563/OUT was withdrawn on-7

uthority to confirm whether approved nt was lawfully intiated timely

oplication 19/00427/FUL withdrawn in

scotland are likely to be owners of site not

ermission in Principle 08/01773/OUT have now lapsed; Planning Authority to ether Berwickshire Housing Association ed interest.

oplication 19/00870/PPP (proposing 10 no. has not been approved as of 01/2021

BL531	BLE2B Main Street, Leitholm	25 No	0	No planning permission granted as of 01/2021 and no evidence o 5 developer involvement.	f
	,			No detail provided by Planning Authority; presumption that	
BL263	Chirnside Station	8	0	4 completions can be recorded within 5 years	
BL329	Whitehall House Estate	7 Yes	4	3 Development already initiated on-site and completions recorded	
BL369	Equestrian Holdings, Fishwick Mains	6 Yes	3	3 Development already initiated on-site and completions recorded	
BL408	Edlington Mill, Chirnside	25 Yes	23	2 Development already initiated on-site and completions recorded	
BL409	Nether Huntlywood Farm	7 Yes	4	3 Development already initiated on-site and completions recorded	
BL432	Gordon East Mains Farm	8 Yes	5	3 Development already initiated on-site and completions recorded	
BL439	Site of former Polwarth Village	10 Yes	2	4 Development already initiated on-site and completions recorded	
BL442	Whitesome Hill Farmhouse	16 Yes	15	1 Development already initiated on-site and completions recorded	
BL446	Garden Ground of Ruthven	7 Yes	3	4 Development already initiated on-site and completions recorded	
BL514	Reedyloch Farm	6 Yes	1	4 Development already initiated on-site and completions recorded No detail provided by Planning Authority; presumption that	
BL520	Hawkslaw Farm	8 Yes	0	8 completions can be recorded within 5 years	
BL543	Lamberton Boarding	5 Yes	4	1 Development already initiated on-site and completions recorded	
BL549	Maines Farm	9 Yes	2	7 Development already initiated on-site and completions recorded	
	Land north east of Old Greenlaw Farm			. ,	
BL590	Cottages Land at Milne Graden West Main Farm	5 Yes	1	3 Development already initiated on-site and completions recorded	
BL609	Steading	12 Yes	1	5 Development already initiated on-site and completions recorded	
BL669	The Mount Youth Hostel	6 Yes	1 4	2 Development already initiated on-site and completions recorded	
BLOOS	Redundant Steading & Plots 1-3, Land	0 165	4	No detail provided by Planning Authority; presumption that	
BL679	south of 1 Kidshielhaugh Farm Cottage	6 Yes	0	4 completions can be recorded within 5 years	
BLOTS	Land and Buildings south west of Crooks	0 163	0	No detail provided by Planning Authority; presumption that	
BL694	Farmhouse	5 Yes	0	5 completions can be recorded within 5 years	
DLUJ4	Turmouse .	5 105	Ū	No detail provided by Planning Authority; presumption that	
BL715	The Shieling	8 Yes	0	8 completions can be recorded within 5 years	
<i>DE</i> /13		0 103	Ũ	No detail provided by Planning Authority; presumption that	
BL729	Bisused Steading Buildings	8 Yes	0	8 completions can be recorded within 5 years	
52723		0 100	Ū	No detail provided by Planning Authority; presumption that	
BL731	Restonhill	9 Yes	0	9 completions can be recorded within 5 years	
			· ·	No planning permission granted as of 01/2021 and no evidence o	f
BL532	zRO16 Preston Farm, Preston	45 No	0	45 developer involvement.	-
DEGOL	BR5 Land and Buildings at west Reston		Ū		Planning Perm
BL533	Mains Farm, Reston	20 No	0	10 No extant planning permission on-site	appears to hav
			· ·	Planning Permission 17/01555/FUL approved 5 no. new dwellings	
				on-site in 02/2020; given small scale of development and	Planning Autho
				availability of highway access to each approved dwelling site is	unfounded; Pla
BR15	BR6 Rear of Primary School, Reston	16 Yes	1	5 likely to be deliverable	withdrawn in (
DIVIS		10 103	-		Planning Appli
					however cond
				No planning permission granted as of 01/2021; site not	clearance prev
BR27	MREST001 Auction Mart, Reston	100 No	0	20 deliverable	deliverable.
51127		200 110	Ũ	No planning permission granted as of 01/2021 and no evidence o	
BR30	AREST004 Reston Long Term 2	38 No	0	8 developer involvement.	
					Planning Appli
				No planning permission granted as of 01/2021 and no evidence o	f were previous
BSW1	BSW2B Coldstream Road, Swinton	25 No	0	5 developer involvement.	likely to be the

ng Permission in Principle 05/02010/OUT is to have now lapsed

ng Authority assertion of 15 no. new dwellings is ided; Planning Application 07/00477/FUL awn in 06/2015.

ng Application 08/01531/FUL remains live er conditions attached to any consent and site nce prevent assessment that the site is

ng Applications 04/00004/OUT & 04/00005/OUT reviously withdrawn on-site; Mr Swinton is o be the owner of site not a developer

	MSWIN002 Land adjacent to Swinton				
BSW15	Primary School	25 Yes	0	10 Planning Permission 18/01540/FUL was initiated in 07/2020 FP visited the site in connection with Planning Application 20/01266/PPP during 09/2020 and observed most/all plots to be built out and a large, completed (5+ bedrooms) house to be	Unlikely that
BL394	Kirkpark, Westruther	15 No	11	4 sitting vacant and unsold The Planning Authority is in receipt of professional advice (copies of which can be provided by FP) issued by the Rural Sales team at Savills UK which sets out that delivery of 6 no. units on-site is	
BWR2	AWESR005 East of Kirkpark, Westruther	6 No	0	6 unviable; therefore the site is not deliverable.	
BL131	Main Street, Whitsome	5 Yes	4	1 Development already initiated on-site and completions recorded	
	BERWICKSHIRE EFFECTIVE SUPPLY			480	
	SBC CLAIMED EFFECTIVE SUPPLY			781	
	DISCREPENCY			301	

hat any more completions will be recorded

CENTRAL

Site No.	Site Name	No. of units	Deliverable?	N. U. D.	0. U. D	. Comment	Contex Plannin
EA10	EA200 Cransfield, Ashkirk ABONC003 Site opposite Memorial Hall,	12	No	(0	12 No planning permission granted as of 01/2021 No planning permission granted as of 01/2021; no evidence of	were p
RB17	Bonchester Bridge	8	No	(0	4 developer involvement; and SBC has not identified owner. No planning permission granted as of 01/2021; no evidence of	
RL473	RC2B Roundabout Farm, Chesters	5	No	(0	5 developer involvement; and SBC has not identified owner.	Matter
							13/002 Plannin
							eviden
EC16	EC2 Caddonhaugh, Clovenfords	6	No	()	 Planning Authority to confirm to establish deliverability. No planning permission granted as of 01/2021; no evidence of 	before
EC17	EC6 Clovenfords West	60	No	(D	20 developer involvement; and SBC has not identified owner. No planning permission granted as of 01/2021 and no evidence of	
RC1	ACRAI001 Crailing Toll	5	No	(C	5 developer involvement.	
EM30	EM9B Chiefswood Road, Darnick	15	Yes	2	2	13 Development already initiated on-site and completions recorded	
RD1	Ruberslaw Drive, Denholm	26	Yes	25	5	1 Development already initiated on-site and completions recorded Four conditions which prohibit development initiation prior to discharge were attached to planning permission and remain to be	Plannin
RD11	Craigend Site, Canongate, Denholm	5	No	(0	5 satisfied; approved dwellings are not deliverable at current time.	on 16/1
RD14	RD4B Denholm Hall Farm, Denholm ADENH001 Denholm Hall Farm East,	19	No	(0	9 Planning Authority to confirm to establish deliverability.	on 30/2
RD17	Denholm	40	No	(C	0 Planning Authority accepts site is not deliverable	
EEA2	EEA12B Earlston Glebe, Earlston	27	No	2	2	0 Planning Authority accepts site is not deliverable	
EEA54	Zro12 Brownlie Yard, Earlston AEARL002 Surplus land at Earlston High	30	Yes	7	7	10 Development already initiated on-site and completions recorded No planning permission granted as of 01/2021; on-site units are	Plannin
EEA62	School	60	No	ſ	D	50 not deliverable at current time.	conside
		00			5	No planning permission granted as of 01/2021; on-site units are	conside
EEA63	AEARL010 East Turfford, Earlston	40	No	(D	20 not deliverable at current time.	
EEA64	AEARL011 Georgefield Site, Earlston	120	No	(D	0 Planning Authority accepts site is not deliverable	
RL97	South-East Eckford	5	Yes	2	4	1 Development already initiated on-site and completions recorded No planning permission granted as of 01/2021; on-site units are	Plannin
RE9	AEDNA002 West Mill, Ednam	12	No	(C	12 not deliverable at current time.No planning permission granted as of 01/2021 and no evidence of	both re
EEI1	AEILD002 West Eildon	5	No	(0	5 developer involvement.	
EGL10	EGL20B Grange, Galashiels		Yes	2	2	9 Development already initiated on-site and completions recorded	
EGL156	Crotchetknowe, Galashiels		No		0	0 Planning Authority accepts site is not deliverable	
EGL157	AGALA024 Easter Langlee, Galashiels		Yes	340		174 Development already initiated on-site and completions recorded	
EGL158	EGL16B South Crotchetknowe, Galashiels	14	No	(0	 Planning Authority accepts site is not deliverable No planning permission granted as of 01/2021 and no evidence of 	
EGL163	EGL41 Buckholm North, Galashiels	180	No	() 1	180 developer involvement.	

ext and Constraints

ning Applications 08/00955/OUT & 10/01695/PPP e previously withdrawn on-site

ters Specified in Conditions Approval 0252/AMC granted on 06/01/2014 pursuant to ning Permission in Principle 04/01022/OUT; no ence that approved development was initiated re 05/01/2016.

ning Permission 17/00228/FUL was granted on-site .6/11/2018 ning Permission 07/01300/FUL was granted on-site 30/11/2012

ning Permission 19/00090/FUL is still under ideration by the Planning Authority

ning Applications 17/01563/FUL & 17/01564/FUL remain under consideration

			No planning permission granted as of 01/2021; no evidence of	
EGL42 Forest Hill, Galashiels	50 No	0	•	
	10 No	0	•	
EGL200 North Ryehaugh, Galashiels	20 No	0	0 Planning Authority accepts site is not deliverable	
				Plannii
				both re
RGALA001 St Aidans Church, Galashiels	16 No	0	16 not deliverable at current time.	buildin
Byethorne and Garden Ground, Galashiels	9 Yes	6	3 Development already initiated on-site and completions recorded Planning Permission 18/01240/FUL approved development and	
Gala Lane 1, Galashiels	8 Yes	0	8 conditions have been discharged No planning permission granted as of 01/2021; on-site units are	
Land west of 8 Hillside Drive, Galashiels	9 No	0	9 not deliverable at current time.	
		-		
Galashiels	39 Yes	0	-	
				Plannii
Huddersfield Street, Galashiels	34 Yes	0	34 conditions have been discharged	consid
-		60	0	Plannii
				Plannii
EGL17B Buckholm Corner, Galashiels	60 No	0	20 not deliverable at current time.	consid
Ellwyn Terrace, Galashiels	38 Yes	35	3 Development already initiated on-site and completions recorded	
Land east, west, and south west of Easter				Plannii
Langlee House, Galashiels	15 No	0	10 No extant planning permission on-site	to hav
EGL32B Ryehaugh, Galashiels	10 No	0	0 Planning Authority accepts site is not deliverable	
Easter Langlee (part AGALA017), Galashiels	90 Yes	30	60 Development already initiated on-site and completions recorded Fourteen conditions which prohibit development initiation prior to discharge were attached to planning permission and remain to be satisfied; approved dwellings are not deliverable at current	Plannii 11/02/
St Aidens (part of AGATT007), Gattonside	59 No	0	20 time.	pendir
			Planning Permission 18/01795/FUL approved on 22/10/2019 and	
EGT10B Orchard Park, , Gattonside	5 Yes	0	5 approved development has been initiated	
Monkswood, Gattonside	47 Yes	39	2 Development already initiated on-site and completions recorded	
			No planning permission granted as of 01/2021; on-site units are	Propos
RHA24B Stirches 2, Hawick	40 No	0	40 not deliverable at current time.	been s
			No planning permission granted as of 01/2021 and no evidence of	F
RHA13B Summerfield 2, Hawick	60 No	0	20 developer involvement.	
RHA24A Crumhaughill, Hawick	49 Yes	26	11 Development already initiated on-site and completions recorded	
RHA128 Former Kings Hotel, Hawick	7 Yes	5	2 Development already initiated on-site and completions recorded	
				Plannii 31/08/
RHAWI010 Hawick Cottage Hospital, Hawick	15 No	0	12 No extant planning permission on-site	was in
		·		
RHAWI011 Factory. Fairhurst Drive. Hawick	9 No	0	7 No extant planning permission on-site	
		·		Plannii
				12/202
RHAWI001 Slitrig Crescent, Hawick	70 No	0	10 No extant planning permission on-site	08/014
				,•=
AHAWI026 Henderson Road. Hawick	6 No	0	6 not deliverable at current time.	
		-		
	Gala Lane 1, Galashiels Land west of 8 Hillside Drive, Galashiels AGALA037 Former Castle Warehouse, Galashiels Huddersfield Street, Galashiels EGL19B Mossilee 1&II EGL17B Buckholm Corner, Galashiels Ellwyn Terrace, Galashiels Land east, west, and south west of Easter Langlee House, Galashiels EGL32B Ryehaugh, Galashiels Easter Langlee (part AGALA017), Galashiels St Aidens (part of AGATT007), Gattonside EGT10B Orchard Park, , Gattonside Monkswood, Gattonside RHA24B Stirches 2, Hawick RHA13B Summerfield 2, Hawick	EGL43 Balmoral Avenue, Galashiels10 NoEGL200 North Ryehaugh, Galashiels20 NoRGALA001 St Aidans Church, Galashiels16 NoByethorne and Garden Ground, Galashiels9 YesGala Lane 1, Galashiels8 YesLand west of 8 Hillside Drive, Galashiels9 NoAGALA037 Former Castle Warehouse,39 YesGalashiels34 YesEGL19B Mossilee I&II120 YesEGL19B Mossilee I&II120 YesLanglee House, Galashiels38 YesLanglee House, Galashiels38 YesLanglee House, Galashiels10 NoEGL32B Ryehaugh, Galashiels10 NoEdstare Langlee (part AGALA017), Galashiels90 YesSt Aldens (part of AGATT007), Gattonside59 NoEGT10B Orchard Park, , Gattonside5 YesRHA24B Stirches 2, Hawick40 NoRHA24B Stirches 2, Hawick49 YesRHA13B Summerfield 2, Hawick49 YesRHA12B Former Kings Hotel, Hawick7 YesRHAVI010 Hawick Cottage Hospital, Hawick9 NoALMVI006 Guthrie Road, Hawick100 NoRHAWI015 Slitrig Crescent, Hawick70 No	EGL43 Balmoral Avenue, Galashiels10 No 20 No0EGL200 North Ryehaugh, Galashiels10 No 20 No0RGALA001 St Aidans Church, Galashiels9 Yes6Gala Lane 1, Galashiels9 Yes0Land west of 8 Hillside Drive, Galashiels9 No0AGALA037 Former Castle Warehouse, Galashiels39 Yes0Calashiels39 Yes0Huddersfield Street, Galashiels34 Yes0EGL198 Mossilee I&II120 Yes60EGL19B Mossilee I&II120 Yes60EGL17B Buckholm Corner, Galashiels60 No0EILAND errace, Galashiels60 No0EGL328 Ryehaugh, Galashiels10 No0EGL328 Ryehaugh, Galashiels10 No0Easter Langlee (part AGALA017), Galashiels90 Yes30St Aidens (part of AGATT007), Gattonside59 No0EGT10B Orchard Park, , Gattonside5 Yes0RHA24B Stirches 2, Hawick60 No0RHA24B Stirches 2, Hawick60 No0RHA24B Crumhaughill, Hawick7 Yes26RHAU101 Haxick Cottage Hospital, Hawick15 No0RHAWI001 Hawick Cottage Hospital, Hawick100 No0RHAWI001 Slitrig Crescent, Hawick70 No0	EEL12 Forest Hill, Galashiels S0 No 0 10 developer involvement; and SEC has not identified owner. No planning permission granted as of 01/2021; no evidence of S developer involvement; and SEC has not identified owner. EGL200 North Rychaugh, Galashiels 10 No 0 5 developer involvement; and SEC has not identified owner. RGALAODI St Adams Church, Calashiels 16 No 0 16 not deliverable at current time. Byethorne and Gardan Ground, Galashiels 9 Yes 6 3 Development already initiated on-site and completions recorded Planning permission granted as of 01/2021; on-site units are a conditions have been discharged Galashiels 8 Yes 0 8 conditions have been discharged Galashiels 9 No 9 not deliverable at current time. Planning permission granted as of 01/2021; on-site units are a conditions have been discharged Galashiels 39 Ves 0 3 conditions have been discharged Galashiels 34 Ves 0 32 conditions have been discharged Huddersfield Street, Galashiels 34 Ves 0 32 conditions have been discharged EGL178 Buckholm Corner, Galashiels 39 Ves 60 10 Development already initiated on-site and completions recorded No planning permission granted as of 01/2021; on-site units are EGL178 Buckholm Corner, Galashiels 10 No 0 10 N

nning Applications 19/00477/FUL & 20/01121/FUL h remain under consideration; existing church ding is Listed Building

nning Application 20/00911/FUL is currently under sideration

nning Authority should identify establishing consent nning Application 20/00436/FUL is currently under sideration proposing 11 no. units

nning Permission in Principle 13/00800/PPP appears ave now lapsed.

nning Permission 09/01043/FUL was approved 02/2016; duration extended under 18/01661/FUL ding conclusion of legal agreement

posal of Application Notification 20/00527/PAN has n submitted on-site; SBC is Applicant.

nning Permission 12/00944/FUL was granted on 08/2015; no evidence that approved development initiated before 30/08/2018.

nning Application 14/00372/PPP withdrawn in 2014; Planning Permission in Principle 01405/OUT appears to have lapsed

5114222			2	No planning permission granted as of 01/2021; on-site units are	
RHA228	AHAWI025 Leishman Place, Hawick	5 No	0	5 not deliverable at current time.	£
	Factory, 7-11 Buccleuch Street, Hawick	10 No	0	No planning permission granted as of 01/2021 and no evidence of 10 developer involvement.	ſ
RHA234	Factory, 7-11 Buccleuch Street, Hawick	10 No	0	No planning permission granted as of 01/2021 and no evidence or	f
	RHA12B Summerfield 1, Hawick	40 No	0	40 developer involvement.	1
RHA3	KHA12B Summerneid 1, Hawick	40 No	0	-	t
RHA58	AHAWI013 & RHA27B Gala Law, Hawick	190 No	0	No planning permission granted as of 01/2021 and no evidence of 20 developer involvement.	1
RHA61	Burnflatbrae, Hawick	44 Yes	41	3 Development already initiated on-site and completions recorded	
RHA7	Hislop Gardens, Hawick	19 Yes	15	4 Development already initiated on-site and completions recorded	
RHA76	Heronhill, Hawick	16 Yes	15	1 Development already initiated on-site and completions recorded	
RHA8	Leaburn 2 (part RHA21B), Hawick	10 Tes 110 No	27	0 Planning Authority accepts site is not deliverable	
RL462	A Cuthbertson (Joinery), Hawick	5 Yes	4	1 Development already initiated on-site and completions recorded	
RHE1	RHE3B Ladyrig View, Heiton	20 Yes	0	20 Site is deliverable	
RHE3	RHE2B Opposite Heiton Mains, Heiton	15 Yes	0	15 Site is deliverable	
11125		15 105	Ū	Planning Permission 18/01085/FUL approved on 23/10/2018 and	l
RJ14	Dounehill II, Jedburgh	20 Yes	18	1 approved development has been initiated.	
RJ2	Sharplaw Road, Jedburgh	60 Yes	50	6 Development already initiated on-site and completions recorded	
RJ28	RJ14B Oxnam Road, Jedburgh	68 Yes	22	18 Development already initiated on-site and completions recorded	
				No planning permission granted as of 01/2021; on-site units are	
RJ57	RJ2B Lochend, Jedburgh	43 No	0	6 not deliverable at current time.	
	, 0		-	Planning Permission 18/00006/FUL approved on 04/04/2018 and	l
RJ58	RJ30B Howden Drive, Jedburgh	80 Yes	0	52 approved development has been initiated	
				No planning permission granted as of 01/2021 and no evidence o	f
RJ59	RJ7B Annefield, Jedburgh	40 No	0	6 developer involvement.	
				No planning permission granted as of 01/2021 and no evidence o	f
RJ61	AJEDB010 Queen Mary Building, Jedburgh	25 No	0	5 developer involvement.	
				No planning permission granted as of 01/2021 and no evidence o	f
RJ68	RJ27D Wildcat Cleuch, Jedburgh	6 No	0	3 developer involvement.	
				No planning permission granted as of 01/2021 and no evidence o	f Plann
RJ73	AJEDB005 Wildcat Gate South, Jedburgh	20 No	0	5 developer involvement.	both r
				No planning permission granted as of 01/2021 and no evidence of	f
RJ74	AJEDB012 Howden Drive South, Jedburgh	5 No	0	5 developer involvement.	
				Five conditions which prohibit development initiation prior to	
				discharge were attached to planning permission and remain to be	e Plann
RJ87	Land east of 25-27 High Street, Jedburgh	7 No	0	4 satisfied; approved dwellings are not deliverable at current time.	dwelli
				Planning Permission 18/00905/FUL approved development and	
RKE101	AKELS025 Abbeyfield, Kelso	15 Yes	0	12 conditions have been discharged	
				No planning permission granted as of 01/2021 and no evidence or	f
RKE103	RKELS001 Former Foundry, Kelso	12 No	0	4 developer involvement.	
					Plann
					dwelli
				Planning Permission 19/01085/FUL approved on 02/07/2019 and	13/00
RKE187	AKELS021 Nethershot Phase 1, Kelso	100 Yes	0	49 development has been initiated	appea
				Matters Specified in Conditions attached to Planning Permission i	
				Principle 13/00259/PPP have not been approved; approved	Plann
RKE188	AKELS022 Hendersyde Phase 1, Kelso	120 No	0	20 dwellings are not deliverable at current time.	appro
RKE194	AKELS026 Nethershot Phase 2, Kelso	100 Yes	0	15 Site is deliverable	
		50 N.	2		Planni
RKE195	RKELS002 Former Kelso High School, Kelso	50 No	0	20 No extant planning permission on-site	appro

Inning Applications 07/00831/OUT & 11/00821/PPP th refused on-site

nning Permission 18/00703/FUL approved 7 no. vellings on 14/11/2018.

Inning Permission 19/01085/FUL approves 49 no. vellings; Planning Permission in Principle /00427/PPP which approved a larger development pears to have lapsed.

Inning Permission in Principle 13/00259/PPP proved on 19/02/2019

nning Application 19/01244/FUL has not yet been proved as of 01/2021

				No planning permission granted as of 01/2021; on-site units are	
RKE5	RKE12B Rosebank 2, Kelso	20 No	0	5 not deliverable at current time.	
RKE87	30 Bowmont Street, Kelso	7 Yes	5	2 Development already initiated on-site and completions recorded	Plar
				Matters Specified in Conditions attached to Planning Permission in	
RKE88	RKE15F & AKELS008 Wallacenick 2, Kelso	300 No	0		in P
RKE90	Broomlands East (part RKE1B), Kelso	57 Yes	29	23 Development already initiated on-site and completions recorded	
RKE91	AKELS009 Broomlands North, Kelso	103 Yes	59	44 Development already initiated on-site and completions recorded	
ELI1	ELI16B Musilie Drive, Lilliesleaf	7 No	0	0 Planning Authority accepts site is not deliverable	
ELI16	ELI2B St Dunstan's, Lilliesleaf	10 Yes	2	 6 Development already initiated on-site and completions recorded No planning permission granted as of 01/2021; no evidence of 	
ELI23	ALILL003 West of St Dunstan, Lilliesleaf	15 No	0	5 developer involvement; and SBC has not identified owner. No detail provided by Planning Authority; presumption that	
BL424	Birkenside Farm	6 Yes	0	4 completions can be recorded within 5 years	
EL361	Land at Huntshaw Farm Steading	9 Yes	7	2 Development already initiated on-site and completions recorded	
EL387	Charlesfield Farm Steading	10 Yes	5	5 Development already initiated on-site and completions recorded	
EL438	Land north east of Hartwoodburn Farm Disused steading north of Whytbank	9 Yes	4	5 Development already initiated on-site and completions recorded	
EL479	Farmhouse	7 Yes	2	5 Development already initiated on-site and completions recorded	
	Hartwoodmyres Farmhouse and Buildings	7 103	2	No detail provided by Planning Authority; presumption that	
EL507	west and north-east	5 Yes	0	5 completions can be recorded within 5 years	
EL531	Former Office Building, Store, and Car Park	8 Yes	2	6 Development already initiated on-site and completions recorded No detail provided by Planning Authority; presumption that	
EL533	Land in Farm Steading agricultural buildings	9 Yes	0	9 completions can be recorded within 5 years	
EL535	Steading buildings south-west of Farmhouse	6 Yes	3	3 Development already initiated on-site and completions recorded No detail provided by Planning Authority; presumption that	
EL615	Steading Buildings	10 Yes	0	10 completions can be recorded within 5 years	
RL155	Edenmouth Farm	11 Yes	4	4 Development already initiated on-site and completions recorded	
RL200	Kinninghall	5 Yes	4	1 Development already initiated on-site and completions recorded	
RL338	Ladyrig Farm Heiton	10 Yes	7	3 Development already initiated on-site and completions recorded	
RL480	Wester Ulston	7 Yes	5	2 Development already initiated on-site and completions recorded	
RL483	Easter Ulston	6 Yes	3	1 Development already initiated on-site and completions recorded	
RL486	Land at Wellrig Farm	5 Yes	3	2 Development already initiated on-site and completions recorded	
RL495	Swinside Townhead Farm	15 Yes	8	5 Development already initiated on-site and completions recorded No detail provided by Planning Authority; presumption that	
RL546	Land north east of Linton Bankhead Farm	6 Yes	0	6 completions can be recorded within 5 years	
RL554	Redundant Steading West Cote Farm	6 Yes	4	2 Development already initiated on-site and completions recorded No detail provided by Planning Authority; presumption that	
RL565	Steading and land at Cleuchhead Farm Redundant steading buildings north-east of	8 Yes	0	4 completions can be recorded within 5 years No detail provided by Planning Authority; presumption that	
RL612	Highridgehall Cottages	7 Yes	0	7 completions can be recorded within 5 years No detail provided by Planning Authority; presumption that	
RL658	Tythehouse Farm	5 Yes	0	5 completions can be recorded within 5 years No planning permission granted as of 01/2021; no evidence of	
EL77	AMAXT002 Meadowbank, Maxton	5 No	0	 2 developer involvement; and SBC has not identified owner. No planning permission granted as of 01/2021; on-site units are 	
EMX1	AMAXT001 East Maxton	10 No	0		Me

Planning Application 17/00459/AMC (registered 03/2017) remains under consideration by the Planning Authority as of 01/2021; therefore Planning Permission n Principle 03/01655/OUT has not lapsed.

Mertoun Estate likely to be landowner not developer.

EM55	EM32B Dingleton Hospital, Melrose	274 Yes	210	50 Development already initiated on-site and completions recorded	Dlanning
EM62	EM4B The Croft	25 No	0	25 No extant planning permission on-site No planning permission granted as of 01/2021; on-site units are	Planning approve
RM21	RMO6B Renwick Gardens, Morebattle	9 No	0	8 not deliverable at current time.	
RM24	AMORE001 West Renwick Gardens, Morebattle	20 No	0	No planning permission granted as of 01/2021; no evidence of 10 developer involvement; and SBC has not identified owner.	Diamin
ENS13	ANEWS005 The Orchard, Newstead ENT15B Sergeants Park II, Newtown St	6 No	0	6 No extant planning permission on-site	Planning not yet k
ENT21	Boswells MNEWT001 RO Auction Mart, Newtown St	57 Yes	53	4 Development already initiated on-site and completions recorded	
ENT22	Boswells ANEWT005 Newtown expansion area,	220 No	0	0 Planning Authority has not included within the effective supply	
ENT25	Newtown St Boswells	900 Yes	0	99 Site is deliverable	
ENT8	ENT4B Melrose Road, Newtown St Boswells	68 Yes	0	30 Site is deliverable	_
					Two pre Principle were fol
EL187	ASELK006 Philiphaugh Steading, Selkirk	32 No	0	10 No extant planning permission on-site	appear t Planning
ESE118 ESE125	ESE2 Kerr's Land, Selkirk ASELK021 Philiphaugh North, Selkirk	24 No 20 No	0 0	24 No extant planning permission on-site0 Planning Authority accepts site is not deliverable	not yet k
					Planning 02/2016
				No planning permission granted as of 01/2021; on-site units are	(proposi
ESE126	RSELK002 St Mary's Church, Selkirk	21 No	0	11 not deliverable at current time. No planning permission granted as of 01/2021; on-site units are	consider
ESE134	MSELK002 Heather Mill, Selkirk	75 No	0	40 not deliverable at current time.	
ESE41	The Priory, Ettrick Road, , Selkirk	15 Yes	9	6 Development already initiated on-site and completions recorded	
ESE45	[The Former] Station Hotel, Selkirk	13 Yes	12	1 Development already initiated on-site and completions recorded No planning permission granted as of 01/2021; on-site units are	
ESE52	ASELK033 Philiphaugh Road, Selkirk	30 No	0	20 not deliverable at current time. Matters Specified in Conditions attached to Planning Permission ir Principle 10/01344/PPP have not been approved; approved	-
ESE54	ESE10B Linglie Road, Selkirk	30 No	0	30 dwellings are not deliverable at current time.	granted extant a Planning dwelling
					12/0137 remains prohibit
				Planning Permission 07/01458/FUL approved on 07/10/2010 and	attached
ESE60	RSELK001 Forest Mill, Selkirk	30 Yes	0	12 approved development has been initiated. Planning Permission 16/01367/FUL approved on 16/06/2017 and	satisfied
ESE73	121-123 High Street, Selkirk	10 Yes	0	10 development has been initiated	
ESE94	Linglie Mill (part of BSELK001), Selkirk	11 Yes	9	2 Development already initiated on-site and completions recorded	

ing Application 18/01385/FUL has not yet been oved as of 01/2021

ing Application 19/01138/FUL (4 no. units) has et been approved as of 01/2021

previous on-site grants of Planning Permission in ple 05/00057/OUT & 06/01304/OUT neither followed by a subsequent application and both ar to have lapsed.

ing Application 19/00074/FUL (13 no. units) has et been approved as of 01/2021

ing Application 05/00341/FUL was withdrawn in 016; Planning Application 20/01563/FUL osing a single dwelling) remains under deration by the Planning Authority as of 01/2021.

ing Permission in Principle 10/01344/PPP was ed on 18/09/2018; therefore consent remains t as of 01/2021.

ing Permission 07/01458/FUL approved 12 no. ing not 16 no.; Planning Permission

1375/FUL was granted on 02/07/2018 and ins extant, however nine conditions which bit development initiation prior to discharge were ned to planning permission and remain to be ied.

	CENTRAL BORDERS EFFECTIVE SUPPLY SBC CLAIMED EFFECTIVE SUPPLY DISCREPENCY		
RT1	RY1B Wauchope Hall, Yetholm	7 No	0
RKI27 RKI6	RY4B Morebattle Road, Yetholm Blunty's Mill, Yetholm	18 No 7 Yes	0 4
EGL220	MTWEE002 Lowood	300 No	0
RS5	Sprouston	18 No	0
RS4	RSP3B Adjacent to Railway Line, Sprouston RSP2B East and south of Sprouston Church,	18 No	0

	Planning Permission 06/02183/FUL approved on 24/12/2008 and	
	development was initiated in 2008; however no house	D
	construction has commenced since 2008 and site appears to be	Plannin
18	constrained and undeliverable.	start co
	Unclear whether planning permission was initiated prior to expiry;	
18	Planning Authority to confirm to establish deliverability.	
	No planning permission granted as of 01/2021 and no evidence of	
80	developer involvement.	
	No planning permission granted as of 01/2021; no evidence of	
6	developer involvement; and SBC has not identified owner.	
3	Development already initiated on-site and completions recorded	
	No planning permission granted as of 01/2021; on-site units are	
3	not deliverable at current time.	
970		

 ing Authority to confirm ability of developer to construction to establish deliverability.

NORTHERN

Site No.	Site Name	No. of units	Deliverable? N. U. D.	0. U. D.	Comment	Context an
TB1	Broughton Green, Broughton	31	Yes	5	6 Development already initiated on-site and completions recorded.	
TB10	TB200 Dreva Road, Broughton	10	No)	No planning permission granted as of 01/2021; no evidence of developer 5 involvement; and SBC has not identified owner.	
TB7	Greenmantle Hotel, Broughton	10	Yes	7	3 Development already initiated on-site and completions recorded.	
						Planning A 11 no. unit
ТВ9	TB10B Springwell Brae, Broughton Land north-east of Stanin Stane,	10	No)	10 No extant planning permission on-site.	Planning A
TC1	Cardrona	7	Yes	4	2 Development already initiated on-site and completions recorded.	
TC2	MCARD006 North of Horsburgh Bridge, Cardrona MCARD007 Land adajcent to	25	Yes ()	Planning Permission 14/00666/FUL approved development and conditions 15 have been discharged	Planning Po 20 no. unit
TL243	Station House, Cardrona	17	Yes 0	ט	17 Site is deliverable.	

TL239	ADOLP003 South of Sandy Hill, Dolphinton	5 Yes	0	Planning Permission 20/01382/PPP has not yet been granted but the Applicant (represented by FP) had undertaken work to obtain Approval of Matters Specified in the Conditions of Planning Permission in Principle 16/00364/PPP prior to its expiry on 03/05/2020 which can be drawn upon in 5 the coming months to secure timely Approval of Conditioned Matters.	Work unde approved o detailed di electricty s
			C C		,
TE11	AEDDL002 North of Belfield, Eddleston	35 No	0	No planning permission granted as of 01/2021; no evidence of developer 11 involvement; and SBC has not identified owner.	
					Planning F
TE12	Land south west and south east of Bowbank Cottages, Eddleston	15 No	0	10 No extant planning permission on-site.	was appro have lapse
		10 110	0	20 6	
TE8	TE6B Burnside, Eddleston	30 No	0	0 Planning Authority accepts site is not deliverable.	
EF1	AFOUN005 South Fountainhall	6 No	0	No planning permission granted as of 01/2021; no evidence of developer 6 involvement; and SBC has not identified owner.	
TI142	MINNE001 Caerlee Mill, Innerleithen	44 Yes	0	Development already initiated on-site, approved dwellings have been 44 completed, and first occupants have moved in.	
TI37	Clough Mills, Innerleithen Land adjacent to St James RC	90 Yes	89	1 Development already initiated on-site and completions recorded.	
	Church, Traquair Road,			Planning Permission 16/00572/FUL approved on 22/12/2016 and	
TI54	Innerleithen	12 Yes	0	12 development has been initiated.	

and Constraints

g Application 19/01532/FUL (proposing units) is still under consideration by the g Authority.

g Permission 14/00666/FUL approved nits on-site

ndertaken by the Applicant to deliver ed dwellings without delay include d discussions with both water and ty statutory undertakers.

ng Permission in Principle 17/00767/PPP proved on 18/10/2018 and appears to psed on 17/10/2020.

TI76	TI3B Peebles Road, Innerleithen	5 Yes	0	Planning Permission has been grantedd and conditions have been 4 discharged	
	TI200 Kirklands/Willowbank,			No planning permission granted as of 01/2021; on-site units are not	
TI77	Innerleithen AINNE004 Kirklands/Willowbank	55 No	0	10 deliverable at current time.	
TI88	II, Innerleithen	150 No	0	0 Planning Authority accepts site is not deliverable. No planning permission granted as of 01/2021 and no evidence of develope	er
ELA11	RLAUD002 Burnmill, Lauder	5 No	0	3 involvement.	
	ALAUD001 West Allanbank,			No planning permission granted as of 01/2021; no evidence of developer	
ELA48	Lauder	100 No	0	20 involvement; and SBC has not identified owner.	
				Planning Permission 18/00792/FUL approved on 05/04/2019 and	
ELA50	ELA12B Wynhead II, Lauder Farm Buildings, Crookston Home	30 Yes	0	30 development has been initiated.	
EL248	Farm	7 Yes	5	1 Development already initiated on-site and completions recorded.	
TL288	Steading Buildings Kingside Steading south of Farmhouse,	10 Yes	0	4 Site is deliverable.	
TL294	Thornylee Farm	5 Yes	4	1 Development already initiated on-site and completions recorded.	
TL300	Steading Buildings Rutherford Cottage and Stable	5 Yes	3	2 Development already initiated on-site and completions recorded.	
TL315	Block to the North Steading buildings north of	6 Yes	3	3 Development already initiated on-site and completions recorded.	
TL328	Glenormiston House	10 Yes	4	6 Development already initiated on-site and completions recorded.	
	Steading buidlings, Rachan Mill			No detail provided by Planning Authority; presumption that completions ca	n
TL346	Farm	5 Yes	0	4 be recorded within 5 years	
	Station Yard (part of AOXTO001),			Planning Permission 15/01456/FUL approved on 30/10/2017 and	
EO16	Oxton	11 Yes	0	11 development has been initiated.	
TP110	TP200 Violet Bank Field, Peebles	53 Yes	52	1 Development already initiated on-site and completions recorded.	
	RPEEB003 Tweedbridge Court,			Planning Permission 19/01471/FUL approved development and conditions	Plannin
TP120	Peebles	50 Yes	0	22 have been discharged	22 no. u
TP134	Craigerne Coach House, Peebles	6 Yes	5	1 Development already initiated on-site and completions recorded.	
	APEEB021 South of South Park,			Planning Permission 18/01026/FUL approved on 23/05/2019 and	Plannin
TP137	Peebles	50 Yes	0	50 development has been initiated.	71 no. u
	MPEEB006 & APEEB044 Rosetta				Planning
TP138	Road, Peebles	130 No	0	20 No extant planning permission on-site.	under c
TP139	Kingsmeadows Mansion House Holiday, Peebles	24 Yes	12	8 Development already initiated on-site and completions recorded.	

ning Permission 19/01471/FUL approves p. units

ning Permission 18/01026/FUL approves p. units

ning Application 13/00444/PPP is still r consideration by the Planning Authority.

TP147	MPEEB007 March Street Mills, Peebles	70 No	0	No planning permission granted as of 01/2021; on-site units are not 30 deliverable at current time.	Planning Ap and appeal
					Application Conditions 07/2008; n Permission
TP91	APEEB031 George Place, Peebles Burnside Way (part of	36 No	0	20 No extant planning permission on-site.	to have lap
ESO22	ASTOW022), Stow	18 Yes	8	10 Development already initiated on-site and completions recorded.	Planning Pe approved ir
ESO31	MSTOW001 Royal Hotel, Stow	11 No	0	5 No extant planning permission on-site.	lapsed
ESO37	Land north of 28 Lauder Road, Stow	6 No	0	Two conditions which prohibit development initiation prior to discharge were attached to planning permission and remain to be satisfied; approve 4 dwellings are not deliverable at current time.	d Planning Pe on 18/02/2
ESO38	ASTOW027 Stagehall II, Stow	12 No	0	6 No extant planning permission on-site.	PInning App considerati
TW29	TW200 Caberston Farmland, Walkerburn AWALK005 Caberston Farmland II,	30 No	0	No planning permission granted as of 01/2021; no evidence of developer 10 involvement; and SBC has not identified owner.	
TW32	Walkerburn TWL8B & AWEST009 Robinsland	100 No	0	0 Planning Authority accepts site is not deliverable.	
TWL24	Steading, West Linton	94 Yes	78	16 Development already initiated on-site and completions recorded.	
	NORTH BORDERS EFFECTIVE SUPPLY			279	
	SBC CLAIMED EFFECTIVE SUPPLY DISCREPENCY			482 203	

Application 17/00063/PPP refused eal dismissed 08/04/2019

ion for Approval of Matters Specified in ons 06/02258/REM was refused in b; no other applications made; Planning on in Principle 04/01653/OUT appears lapsed.

Pemission 07/00150/FUL was d in 07/2008 and appears to have now

Permission 16/01461/PPP approved 2/2019

Application 20/01053/FUL is still under ation by the Planning Authority.

SOUTHERN

Site Name	No. of units Deliverable?	N. U. D.	. U. D. Comment No planning permission granted as of 01/2021; no evider	Context a
AETTR002 Hopehouse East, Ettrick	5 No	0	 developer involvement; and SBC has not identified owne No planning permission granted as of 01/2021; no evider 	r.
AETTR004 Hopehouse North East, Ettrick	5 No	0	2 developer involvement; and SBC has not identified owne	r.
AETTR003 Hopehouse West, Ettrick	5 Yes	1	3 Development already initiated on-site and completions r	ecorded.
Yarrow Feus, Yarrow	5 Yes	2	3 Development already initiated on-site and completions r No detail provided by Planning Authority; presumption tl	
Land north west of Woodburn Farm	7 Yes	0	5 completions can be recorded within 5 years	
RNE2B South of Holmhead, Newcastleton	5 Yes	0	2 Site is deliverable. Planning Permission 15/00658/FUL approved on 02/10/2	2015 and
Land south west of the Police Station, Newcastleton	7 Yes	0	7 development has been initiated.	
MNEWC001 Caravan Site, Newcastleton	20 Yes	1	8 Development already initiated on-site and completions r No planning permission granted as of 01/2021; no evider	
AROBE003 Site adjacent to Kirk'oer, Roberton	5	0	2 developer involvement; and SBC has not identified owne	r.
AROBE001 Roberton West	5 No	0	0 Planning Authority accepts site is not deliverable.	
EY5B Minchmoor Road East, Yarrowford	5 Yes	0	1 Site is deliverable.	

SOUTH BORDERS EFFECTIVE SUPPLY SBC CLAIMED EFFECTIVE SUPPLY DISCREPENCY 29 35

6

t and Constraints

